ROUTING: Urgent Rush	Contract Routing Form	printed on: 03/26/2019
Contract between: and Dept. or Division: Name/Phone Number:	Madison Commercial Landscap Engineering Division	es Inc
Project: Annual Horizont al Work (District 1 & 9)	al Sawcutting of Corete Sid - 2019	ewalk and Incident
Contract No.: 8369 Enactment No.: RES-19-00 Dollar Amount: 110,010.2		54876 Date: 03/25/2019
(Please DATE before rout:	ing)	
Signatures Required	Date Received	Date Signed
City Clerk	1 3-26.19	3-26.19
Director of Civil Rights	1 3/27/19	1 4.1.19 FNJ
Risk Manager	1 4.1.19	1 4.1.19 mai
Finance Director	1 4.1.19	1 HILLIGMOR
City Attorney	3421 4-1-19	14-02-19
Mayor	1 4.0A.19	14.2.19

Please return signed Contracts to the City Clerk's Office Room 103, City-County Building for filing.

Original + 2 Copies

03/26/2019 15:04:52 enjls - Bill McGlynn 261-4537

Dis Rights: OK / N/A / Problem - Hold Prev Wage: (A) Agency / No Contract Value: <u>110,010,20</u> AA Plan: <u>Approved</u> Amendment / Addendum # Type: POS / Jowp / Sbdv / Gov't / Grant / W/ Goal / Loan / Agrmt

.



Legislation Details (With Text)

File #:	54876	Version:	1	Name:	Awarding Public Works Contract No 8369 Annual Horizontal Sawcutting of Concrete Sidewalk and Incidental Work - 2019.
Туре:	Resolution			Status:	Passed
File created:	2/25/2019			In control:	Engineering Division
On agenda:	3/19/2019			Final action:	3/19/2019
Enactment date:	3/25/2019			Enactment #:	RES-19-00213
Title:	•			ct No. 8369, Anni) - 2019. (1st & 9	ual Horizontal Sawcutting of Concrete Sidewalk and th ADs)
Sponsors:	BOARD OF PU	JBLIC WOF	RKS		
Indexes:					

```
Code sections:
```

Attachments: 1. Contract 8369.pdf

Date	Ver.	Action By	Action	Result
3/19/2019	1	COMMON COUNCIL	Adopt Under Suspension of Rules 2.04, 2.05, 2.24, and 2.25	Pass
3/6/2019	1	BOARD OF PUBLIC WORKS		
2/25/2019	1	Engineering Division	Refer	

The proposed resolution awards the contract for the annual sawcutting and sidewalk repair for 2019 in aldermanic districts 1 and 9 at a total estimated cost of \$113,310. Funding for the work is included in the adopted 2019 capital budget via the Sidewalk Program in Engineering Pedestrian and Bicycle via GO Borrowing.

MUNIS: 11876-403-200

Awarding Public Works Contract No. 8369, Annual Horizontal Sawcutting of Concrete Sidewalk and Incidental Work (Districts 1 & 9) - 2019. (1st & 9th ADs)

BE IT RESOLVED, that the following low bids for miscellaneous improvements be accepted and that the Mayor and City Clerk be and are hereby authorized and directed to enter into a contract with the low bidder contained herein, subject to the Contractor's compliance with Section 39.02 of the Madison General Ordinances concerning compliance with the Affirmative Action provisions and subject to the Contractor's compliance with Section 33.07 of the Madison General Ordinances regarding Best Value Contracting:

BE IT FURTHER RESOLVED, that the funds be encumbered to cover the cost of the projects contained herein.

See attached document (Contract No. 8369) for itemization of bids.

CDD 3-26-19

CONTRACT NO. 8369

ANNUAL HORIZONTAL SAWCUTTING OF CONCRETE SIDEWALK AND INCIDENTAL WORK (DISTRICTS 1 & 9) - 2019

MADISON COMMERCIAL LANDSCAPES INC.

\$110,010.20

Acct. No. 11876-403-200:54425 (91382) Contingency 3%<u>+</u> \$110,010.20 <u>3,299.80</u>

GRAND TOTAL

<u>\$113,310.00</u>

Company Lookup Summary

Jurisdiction: Wisconsin

Domographico								
Demographics								
Company Name: Western Surety Company SBS Company Number: 54219777		NAIC	CoCode: 13188			Name: 46-0204900		
Domicile Type: Foreign		State	of Domicile: South Dakota		Count	try of Domicile:		
NAIC Group Number: 218 - CNA INS GRP Merger Flag: No		Organ	ization Type: Stock		Date o	of Incorporation	n: 07/10/1900	
Address								
Business Address	Mailing Add			Statutory Home Office A	ddress		Administrative (Office Address
151 N FRANKLIN ST CHICAGO, IL 60606	151 N FRAN CHICAGO, II			101 S REID ST SIOUX FALLS, SD 57103			N FRANKLIN ST CAGO, IL 60606	
United States	United State:	5		United States		Unite	d States	
Phone, Email, Website								
Phone		Email			Webs			
Type Numł Fax Phone (312)	260-4376	No resu	ilts found.		No resi	ults found.		
· · · · · · · · · · · · · · · · · · ·	822-5000							
· · · · · · · · · · · · · · · · · · ·								
Company Type								
Company Type: Property and Casuality		C 4-4-			64-4-1	- D-t 05/20/	0.42	
Status: Active Effective Date: 05/29/1942			s Reason: ay State ID: 111843		Statu	s Date: 05/29/*	942	
Issue Date: 05/29/1942			val Date:		File D			
Articles of Incorporation Received: No		Articl	e No:		COA	Number:		
Appointments				ander i den den de Kenter de La des seus antiquembres Mander : e statute des des des des de Mander de Canada de Santa de Santa de Santa de Santa de Santa de Santa de				
Show 10 v entries	-	AIDAI	Showing 1 to 3 c		oritu Annala	Q	patricia w	nan marina ann an
Licensee Name PATRICIA WEBER	License Number 8198989	NPN 8198989	License Type Intermediary (Agent) Indivi	Line of Auth dual Casualty	07/09/2	ntment Date	Effective Date 02/22/2019	Expiration Date 03/15/2020
PATRICIA WORTHINGTON-BRICE	289352	289352	Intermediary (Agent) Indiv	การสมอาการการสมอาการการที่สาวการสมอาณาราวราชาติ	03/25/1		02/22/2019	03/15/2020
PATRICIA WANECKI	6512852	6512852	Intermediary (Agent) Indiv	dual Casualty	02/18/2		02/22/2019	03/15/2020
						Firs	Previous	1 Next Last
	······································			· · · · · · · · · · · · · · · · · · ·				
Line Of Business								
Line of Business			Citation Ty					Effective Date
Fidelity Insurance Liability and Incidental Medical Expense Insura	ance (other than auto	mobile)	Fidelity Inst Liability and	urance i Incidental Medical Expens	e Insurance (other	r than automobil	3)	05/29/1942
Surety Insurance			Surety Insu					05/29/1942
Contact								ang (1999) (1997) (1999) (1997) (1999) (1999) (1999) (1999) (1999) (1999) (1999) (1999) (1999) (1999) (1999) (1
QUITING								
			Proformed Name	Nomo	Email	Dhone	Addrone	
Contact Type Registered Agent for Service of Process			Preferred Name	Name *	E-mail	Phone	Address Other	
Contact Type			Preferred Name	Name *	E-mail	Phone	Other CT CORPORAT	
Contact Type			Preferred Name	Name •	E-mail	Phone	Other CT CORPORAT 301 S BEDFOR MADISON, WI	D ST STE 1
Contact Type			Preferred Name	Name	E-mail	Phone	Other CT CORPORAT 301 S BEDFOR	D ST STE 1
Contact Type			Preferred Name	Name	E-mail	Phone	Other CT CORPORAT 301 S BEDFOR MADISON, WI United States C	D ST STE 1
Contact Type			Preferred Name	Name	E-mail	Phone	Other CT CORPORAT 301 S BEDFOR MADISON, WI United States C	D ST STE 1
Contact Type Registered Agent for Service of Process			Preferred Name		E-mail	Phone	Other CT CORPORAT 301 S BEDFOR MADISON, WI United States C	D ST STE 1
Contact Type Registered Agent for Service of Process Company Merger No results found.			Preferred Name	Name 	E-mail	Phone	Other CT CORPORAT 301 S BEDFOR MADISON, WI United States C	D ST STE 1
Contact Type Registered Agent for Service of Process			Preferred Name		E-mail	Phone .	Other CT CORPORAT 301 S BEDFOR MADISON, WI United States C	D ST STE 1

Company Lookup Summary

© 2019 National Association of Insurance Commissioners, Ali rights rese

\$110,010.20 FILE

BID OF MADISON COMMERCIAL LANDSCAPES INC.

2019

PROPOSAL, CONTRACT, BOND AND SPECIFICATIONS

FOR

ANNUAL HORIZONTAL SAWCUTTING OF CONCRETE SIDEWALK AND INCIDENTAL WORK (DISTRICT 1 & 9) - 2019

CONTRACT NO. 8369

MUNIS NO. 11876

IN

MADISON, DANE COUNTY, WISCONSIN

AWARDED BY THE COMMON COUNCIL MADISON, WISCONSIN ON MARCH 19, 2019

> CITY ENGINEERING DIVISION 1600 EMIL STREET MADISON, WISCONSIN 53713

https://bidexpress.com/login

ANNUAL HORIZONTAL SAWCUTTING OF CONCRETE SIDEWALK AND INCIDENTAL WORK (DISTRICT 1 & 9) - 2019 CONTRACT NO. 8369

INDEX

SECTION B: PROPOSAL SECTION	SECTION A: ADVERTISEMENT FOR BIDS AND INSTRUCTIONS TO BIDDERS	A-1
SECTION D: SPECIAL PROVISIONS	SECTION B: PROPOSAL SECTION	B-1
SECTION E: BIDDER'S ACKNOWLEDGEMENT	SECTION C: SMALL BUSINESS ENTERPRISE	C-1
SECTION F: BEST VALUE CONTRACTING	SECTION D: SPECIAL PROVISIONS	D-1
SECTION G: BID BOND	SECTION E: BIDDER'S ACKNOWLEDGEMENT	E-1
SECTION H: AGREEMENT	SECTION F: BEST VALUE CONTRACTING	F-1
	SECTION G: BID BOND	G-1
SECTION I: PAYMENT AND PERFORMANCE BONDI-1	SECTION H: AGREEMENT	H-1
	SECTION I: PAYMENT AND PERFORMANCE BOND	i-1

This Proposal, and Agreement have been prepared by:

CITY ENGINEERING DIVISION CITY OF MADISON MADISON, DANE COUNTY, WISCONSIN

i

Robert F. Phillips, P.E., City Engineer

RFP: WJM

SECTION A: ADVERTISEMENT FOR BIDS AND INSTRUCTIONS TO BIDDERS

REQUEST FOR BID FOR PUBLIC WORKS CONSTRUCTION CITY OF MADISON, WISCONSIN

A BEST VALUE CONTRACTING MUNICIPALITY

PROJECT NAME:	ANNUAL HORIZONTAL SAWCUTTING OF
	CONCRETE SIDEWALK AND INCIDENTAL
	WORK (DISTRICT 1 & 9) - 2019
CONTRACT NO.:	8369
SBE GOAL	3%
BID BOND	5%
SBE PRE BID MEETING (1:00 P.M.)	02/15/2019
PREQUALIFICATION APPLICATION DUE (2:00 P.M.)	02/14/2019
BID SUBMISSION (2:00 P.M.)	02/21/2019
BID OPEN (2:30 P.M.)	02/21/2019
PUBLISHED IN WSJ	02/07/2019 & 02/14/2019

SBE PRE BID MEETING: Representatives of the Affirmative Action Department will be present to discuss the Small Business Enterprise requirements at 1600 Emil Street, Madison Wisconsin.

PREQUALIFICATION APPLICATION: Forms are available on our website, <u>www.cityofmadison.com/business/pw/forms.cfm</u>. If not currently prequalified in the categories listed in Section A, an amendment to your Prequalification will need to be submitted prior to the same due date. Postmark is not applicable.

<u>BIDS TO BE SUBMITTED</u> by hand to 1600 EMIL ST., MADISON, WI 53713 or online at <u>www.bidexpress.com</u>.

THE BID OPENING is at 1600 EMIL ST., MADISON, WI 53713.

STANDARD SPECIFICATIONS

The City of Madison's Standard Specifications for Public Works Construction - 2019 Edition, as supplemented and amended from time to time, forms a part of these contract documents as if attached hereto.

These standard specifications are available on the City of Madison Public Works website, www.cityofmadison.com/Business/PW/specs.cfm.

The Contractor shall review these Specifications prior to preparation of proposals for the work to be done under this contract, with specific attention to Article 102, "BIDDING REQUIREMENTS AND CONDITIONS" and Article 103, "AWARD AND EXECUTION OF THE CONTRACT." For the convenience of the bidder, below are highlights of three subsections of the specifications.

SECTION 102.1: PRE-QUALIFICATION OF BIDDERS

In accordance with Wisconsin State Statutes 66.0901 (2) and (3), all bidders must submit to the Board of Public Works proof of responsibility on forms furnished by the City. The City requires that all bidders be qualified on a biennial basis.

Bidders must present satisfactory evidence that they have been regularly engaged in the type of work specified herein and they are fully prepared with necessary capital, materials, machinery and supervisory personnel to conduct the work to be contracted for to the satisfaction of the City. All bidders must be prequalified by the Board of Public Works for the type of construction on which they are bidding prior to the opening of the bid. In accordance with Section 39.02(9)(a)I. of the General Ordinances, all bidders shall submit in writing to the Affirmative Action Division Manager of the City of Madison, a Certificate of Compliance or an Affirmative Action Plan at the same time or prior to the submission of the proof of responsibility forms.

The bidder shall be disqualified if the bidder fails to or refuses to, prior to opening of the bid, submit a Certificate of compliance, Affirmative Action Plan or Affirmative Action Data Update, as applicable, as defined by Section 39.02 of the General Ordinances (entitled Affirmative Action) and as required by Section 102.11 of the Standard Specifications.

SECTION 102.4 PROPOSAL

No bid will be accepted that does not contain an adequate or reasonable price for each and every item named in the Schedule of Unit Prices.

A lump sum bid for the work in accordance with the plans and specifications is required. The lump sum bid must be the same as the total amounts bid for the various items and it shall be inserted in the space provided.

All papers bound with or attached to the proposal form are considered a part thereof and must not be detached or altered when the proposal is submitted. The plans, specifications and other documents designated in the proposal form will be considered a part of the proposal whether attached or not.

A proposal submitted by an individual shall be signed by the bidder or by a duly authorized agent. A proposal submitted by a partnership shall be signed by a member/partner or by a duly authorized agent thereof. A proposal submitted by a corporation shall be signed by an authorized officer or duly authorized registered agent of such corporation, and the proposal shall show the name of the State under the laws of which such corporation was chartered. The required signatures shall in all cases appear in the space provided thereof on the proposal.

Each proposal shall be placed, together with the proposal guaranty, in a sealed envelope, so marked as to indicate name of project, the contract number or option to which it applies, and the name and address of the Contractor or submitted electronically through Bid Express (<u>www.bidexpress.com</u>). Proposals will be accepted at the location, the time and the date designated in the advertisement. Proposals received after the time and date designated will be returned to the bidder unopened.

SECTION 102.5: BID DEPOSIT (PROPOSAL GUARANTY)

All bids, sealed or electronic, must be accompanied with a Bid Bond (City of Madison form) equal to at least 5% of the bid or a Certificate of Annual/Biennial Bid Bond or certified check, payable to the City Treasurer. Bid deposit of the successful bidders shall be returned within forty-eight (48) hours following execution of the contract and bond as required.

MINOR DISCREPENCIES

Bidder is responsible for submitting all forms necessary for the City to determine compliance with State and City bidding requirements. Nothwithstanding any language to the contrary contained herein, the City may exercise its discretion to allow bidders to correct or supplement submissions after bid opening, if the minor discrepancy, bid irregularity or omission is insignificant and not one related to price, quality, quantity, time of completion or performance of the contract.

Bidders for this Contract(s) must be Pre-Qualified for at least one of the following type(s) of construction denoted by an \boxtimes

Building Demolition Asbestos Removal 110 D Building Demolition 101 120 House Mover Street, Utility and Site Construction 201 Asphalt Paving Retaining Walls, Precast Modular Units 265 🔲 Blasting 270 Retaining Walls, Reinforced Concrete 205 210 Boring/Pipe Jacking 275 🗌 Sanitary, Storm Sewer and Water Main 215 Concrete Paving Construction 220 Con. Sidewalk/Curb & Gutter/Misc. Flat Work 276 Sawcutting 280 🗍 221 \Box Concrete Bases and Other Concrete Work Sewer Lateral Drain Cleaning/Internal TV Insp. 222 Concrete Removal 285 🗌 Sewer Lining 290 🗌 225 Dredging Sewer Pipe Bursting 295 🗌 230 Fencing Soil Borings Fiber Optic Cable/Conduit Installation 235 300 🗍 Soil Nailing 240 Grading and Earthwork 305 🔲 Storm & Sanitary Sewer Laterals & Water Svc. Horizontal Saw Cutting of Sidewalk 241 310 🗍 Street Construction 242 Infrared Seamless Patching 315 Street Lighting 318 🗍 Landscaping, Maintenance 245 Tennis Court Resurfacing Ecological Restoration 246 320 🗍 Traffic Signals 250 Landscaping, Site and Street 325 Traffic Signing & Marking Parking Ramp Maintenance 251 332 Tree pruning/removal Pavement Marking 252 333 🗌 Tree, pesticide treatment of 255 Pavement Sealcoating and Crack Sealing 335 Trucking Utility Transmission Lines including Natural Gas, 260 Petroleum Above/Below Ground Storage 340 Tank Removal/Installation Electrical & Communications 262 🔲 Playground Installer 399 🗌 Other_ **Bridge Construction** Bridge Construction and/or Repair 501 Building Construction Floor Covering (including carpet, ceramic tile installation, 437 🗍 Metals 401 Painting and Wallcovering rubber, VCT 440 445 🗖 402 **Building Automation Systems** Plumbing Concrete 450 🗌 403 Pump Repair 455 🗌 Doors and Windows 404 Pump Systems Electrical - Power, Lighting & Communications Roofing and Moisture Protection 405 460 Elevator - Lifts 410 464 Tower Crane Operator Fire Suppression 461 Solar Photovoltaic/Hot Water Systems 412 Furnishings - Furniture and Window Treatments General Building Construction, Equal or Less than \$250,000 Soil/Groundwater Remediation 413 465 466 Warning Sirens 415 General Building Construction, \$250,000 to \$1,500,000 420 470 Water Supply Elevated Tanks 425 General Building Construction, Over \$1,500,000 475 🗌 Water Supply Wells Wood, Plastics & Composites - Structural & 428 Glass and/or Glazing 480 🗖 429 Hazardous Material Removal Architectural Heating, Ventilating and Air Conditioning (HVAC) 430 499 🗌 Other 433 Insulation - Thermal 435 🔲 Masonry/Tuck pointing State of Wisconsin Certifications 🗌 Class 5 Blaster - Blasting Operations and Activities 2500 feet and closer to inhabited buildings for quarries, open pits and 1 road cuts. Class 6 Blaster - Blasting Operations and Activities 2500 feet and closer to inhabited buildings for trenches, site 2 excavations, basements, underwater demolition, underground excavations, or structures 15 feet or less in height. 3 Class 7 Blaster - Blasting Operations and Activities for structures greater than 15 ' in height, bridges, towers, and any of the objects or purposes listed as "Class 5 Blaster or Class 6 Blaster". Petroleum Above/Below Ground Storage Tank Removal and Installation (Attach copies of State Certifications.) 4 5 Hazardous Material Removal (Contractor to be certified for asbestos and lead abatement per the Wisconsin Department of Health Services, Asbestos and Lead Section (A&LS).) See the following link for application: www.dhs.wisconsin.gov/Asbestos/Cert. State of Wisconsin Performance of Asbestos Abatement Certificate must be attached. 6 Certification number as a Certified Arborist or Certified Tree Worker as administered by the International Society of Arboriculture Pesticide application (Certification for Commercial Applicator For Hire with the certification in the category of turf and landscape (3.0) and possess a current license issued by the DATCP) 8 State of Wisconsin Master Plumbers License.

SECTION B: PROPOSAL

Please refer to the Bid Express Website at <u>https://bidexpress.com</u> look up contract number and go to Section B: Proposal Page

You can access all City of Madison bid solicitations for FREE at www.bidexpress.com

Click on the "Register for Free" button and follow the instructions to register your company and yourself. You will be asked for a payment subscription preference, since you may wish to bid online someday. Simply choose the method to pay on a 'per bid' basis. This requires no payment until / unless you actually bid online. You can also choose the monthly subscription plan at this time. You will, however, be asked to provide payment information. Remember, you can change your preference at anytime. You will then be able to complete your free registration and have full access to the site. Your free access does not require completion of the 'Digital ID' process, so you will have instant access for viewing and downloading. To be prepared in case you ever do wish to bid online, you may wish to establish your digital ID also, since you cannot bid without a Digital ID.

If you have any problems with the free registration process, you can call the bidexpress help team, toll free at 1-888-352-2439 (option 1, option1).

SECTION C: SMALL BUSINESS ENTERPRISE

Instructions to Bidders City of Madison SBE Program Information

Small Business Enterprise (SBE) Program Information

2.1 Policy and Goal

2

The City of Madison reaffirms its policy of nondiscrimination in the conduct of City business by maintaining a procurement process which remains open to all who have the potential and ability to sell goods and services to the City. It is the policy of the City of Madison to allow Small Business Enterprises (SBE) maximum feasible opportunity to participate in City of Madison contracting. The bidder acknowledges that its bid has been submitted in accordance with the SBE program and is for the public's protection and welfare.

Please refer to the "ADVERTISEMENT FOR BIDS" for the goal for the utilization of SBEs on this project. SBEs may participate as subcontractors, vendors and/or suppliers, which provide a commercially useful function. The dollar value for SBE suppliers or 'materials only' vendors shall be discounted to 60% for purposes of meeting SBE goals.

A bidder which achieves or exceeds the SBE goal will be in compliance with the SBE requirements of this project. In the event that the bidder is unable to achieve the SBE goal, the bidder must demonstrate that a good faith effort to do so was made. Failure to either achieve the goal or demonstrate a good faith effort to do so will be grounds for the bidder being deemed a non-responsible contractor ineligible for award of this contract.

A bidder may count towards its attainment of the SBE goal only those expenditures to SBEs that perform a commercially useful function. For purposes of evaluating a bidder's responsiveness to the attainment of the SBE goal, the contract participation by an SBE is based on the percentage of the total base bid proposed by the Contractor. The total base bid price is inclusive of all addenda.

Work performed by an SBE firm in a particular transaction can be counted toward the goal only if it involves a commercially useful function. That is, in light of industry practices and other relevant considerations, does the SBE firm have a necessary and useful role in the transaction, of a kind for which there is a market outside the context of the SBE Program, or is the firm's role a superfluous step added in an attempt to obtain credit towards goals? If, in the judgment of the Affirmative Action Division, the SBE firm will not perform a commercially useful function in the transaction, no credit towards goals will be awarded.

The question of whether a firm is performing a commercially useful function is completely separate from the question of whether the firm is an eligible SBE. A firm is eligible if it meets the definitional criteria and ownership and control requirements, as set forth in the City of Madison's SBE Program.

If the City of Madison determines that the SBE firm is performing a commercially useful function, then the City of Madison must then decide what that function is. If the commercially useful function is that of an SBE vendor / supplier that regularly transacts business with the respective product, then the City of Madison will count 60% of the value of the product supplied toward SBE goals.

To be counted, the SBE vendor / supplier must be engaged in selling the product in question to the public. This is important in distinguishing an SBE vendor / supplier, which has a regular trade with a variety of customers, from a firm which performs supplier-like functions on an <u>ad hoc</u> basis or for only one or two contractors with whom it has a special relationship.

A supplier of bulk goods may qualify as an eligible SBE vendor / supplier if it either maintains an inventory or owns or operates distribution equipment. With respect to the distribution equipment; e.g., a fleet of trucks, the term "operates" is intended to cover a situation in which the supplier leases the equipment on a regular basis for its entire business. It is not intended to cover a situation in which the firm simply provides drivers for trucks owned or leased by another party; e.g., a prime contractor, or leases such a party's trucks on an <u>ad hoc</u> basis for a specific job.

If the commercially useful function being performed is not that of a qualified SBE vendor / supplier, but rather that of delivery of products, obtaining bonding or insurance, procurement of personnel, acting as a broker or manufacturer's representative in the procurement of supplies, facilities, or materials, etc., only the fees or commissions will apply towards the goal.

For example, a business that simply transfers title of a product from manufacturer to ultimate purchaser; e. g., a sales representative who re-invoices a steel product from the steel company to the Contractor, or a firm that puts a product into a container for delivery would not be considered a qualified SBE vendor / supplier. The Contractor would not receive credit based on a percentage of the cost of the product for working with such firms.

Concerning the use of services that help the Contractor obtain needed supplies, personnel, materials or equipment to perform a contract: only the fee received by the service provider will be counted toward the goal. For example, use of a SBE sales representative or distributor for a steel company, if performing a commercially useful function at all, would entitle the Contractor receiving the steel to count only the fee paid to the representative or distributor toward the goal. This provision would also govern fees for professional and other services obtained expressly and solely to perform work relating to a specific contract.

Concerning transportation or delivery services: if an SBE trucking company picks up a product from a manufacturer or a qualified vendor / supplier and delivers the product to the Contractor, the commercially useful function it is performing is not that of a supplier, but simply that of a transporter of goods. Unless the trucking company is itself the manufacturer or a qualified vendor / supplier in the product, credit cannot be given based on a percentage of the cost of the product. Rather, credit would be allowed for the cost of the transportation service.

The City is aware that the rule's language does not explicitly mention every kind of business that may contribute work on this project. In administering these programs, the City would, on a case-by-case basis, determine the appropriate counting formula to apply in a particular situation.

2.2 Contract Compliance

Questions concerning the SBE Program shall be directed to the Contract Compliance Officer of the City of Madison Department of Civil Rights, Affirmative Action Division, 210 Martin Luther King, Jr. Blvd., Room 523, Madison, WI 53703; telephone (608) 266-4910.

2.3 Certification of SBE by City of Madison

The Affirmative Action Division maintains a directory of SBEs which are currently certified as such by the City of Madison. Contact the Contract Compliance Officer as indicated in Section 2.2 to receive a copy of the SBE Directory or you may access the SBE Directory online at www.cityofmadison.com/dcr/aaTBDir.cfm.

All contractors, subcontractors, vendors and suppliers seeking SBE status must complete and submit the Targeted Business Certification Application to the City of Madison Affirmative Action Division by the time and date established for receipt of bids. A copy of the Targeted Business Certification Application is available by contacting the Contract Compliance Officer at the address and telephone indicated in Section 2.2 or you may access the Targeted Business Certification Application online at www.cityofmadison.com/dcr/aaTBDir.cfm. Submittal of the Targeted Business Certification Application by the time specified does not guarantee that the applicant will be certified as a SBE eligible to be utilized towards meeting the SBE goal for this project.

2.4 Small Business Enterprise Compliance Report

2.4.1 Good Faith Efforts

Bidders shall take all necessary affirmative steps to assure that SBEs are utilized when possible and that the established SBE goal for this project is achieved. A contractor who self performs a portion of the work, and is pre-qualified to perform that category of work, may subcontract that portion of the work, but shall not be required to do so. When a bidder is unable to achieve the established SBE goal, the bidder must demonstrate that a good faith effort to do so was made. Such a good faith effort should include the following:

- 2.4.1.1 Attendance at the pre-bid meeting.
- 2.4.1.2 Using the City of Madison's directory of certified SBEs to identify SBEs from which to solicit bids.
- 2.4.1.3 Assuring that SBEs are solicited whenever they are potential sources.
- 2.4.1.4 Referring prospective SBEs to the City of Madison Affirmative Action Division for certification.
- 2.4.1.5 Dividing total project requirements into smaller tasks and/or quantities, where economically feasible, to permit maximum feasible SBE participation.
- 2.4.1.6 Establishing delivery schedules, where requirements permit, which will encourage participation by SBEs.
- 2.4.1.7 Providing SBEs with specific information regarding the work to be performed.
- 2.4.1.8 Contacting SBEs in advance of the deadline to allow such businesses sufficient time to prepare a bid.
- 2.4.1.9 Utilizing the bid of a qualified and competent SBE when the bid of such a business is deemed reasonable (i.e. 5% above the lowest bidder), although not necessarily low.
- 2.4.1.10 Contacting SBEs which submit a bid, to inquire about the details of the bid and confirm that the scope of the work was interpreted as intended.
- 2.4.1.11 Completion of Cover Page (page C-6), Summary Sheet (page C-7) and SBE Contact Reports (pages C-8 and C9) if applicable.

2.4.2 Reporting SBE Utilization and Good Faith Efforts

The Small Business Enterprise Compliance Report is to be submitted by the <u>bidder</u> with the bid: This report is due by the specified bid closing time and date. Bids submitted without a completed SBE Compliance Report as outlined below may be deemed non-responsible and the bidder ineligible for award of this contract. Nothwithstanding any language to the contrary contained herein, the City may exercise its discretion to allow bidders to correct or supplement submissions after bid opening, if the minor discrepancy, bid irregularity or omission is insignificant and not one related to price, quality, quantity, time of completion, performance of the contract, or percentage of SBE utilization.

- 2.4.2.1 If the Bidder <u>meets or exceeds</u> the goal established for SBE utilization, the Small Business Enterprise Compliance Report shall consist of the following:
 - 2.4.2.1.1 Cover Page, Page C-6; and
 - 2.4.2.1.2 **Summary Sheet,** C-7.
- 2.4.2.2 If the bidder <u>does not meet</u> the goal established for SBE utilization, the Small Business Enterprise Compliance Report shall consist of the following:
 - 2.4.2.2.1 Cover Page, Page C-6;
 - 2.4.2.2.2 Summary Sheet, C-7; and
 - 2.4.2.2.3 **SBE Contact Report,** C-8 and C-9. (A <u>separate</u> Contact Report must be completed for <u>each applicable</u> SBE which is <u>not</u> utilized.)

2.5 Appeal Procedure

A bidder which does not achieve the established goal and is found non-responsible for failure to demonstrate a good faith effort to achieve such goal and subsequently denied eligibility for award of contract may appeal that decision to the Small Business Enterprises Appeals Committee. All appeals shall be made in writing, and shall be delivered to and received by the City Engineer no later than 4:30 PM on the third business day following the bidder's receipt of the written notification of ineligibility by the Affirmative Action Division Manager. Postmark not acceptable. The notice of appeal shall state the basis for the appeal of the decision of the Affirmative Action Division Manager. The Appeal shall take place in accordance with Madison General Ordinance 33.54.

2.6 SBE Requirements After Award of the Contract

The successful bidder shall identify SBE subcontractors, suppliers and vendors on the subcontractor list in accordance with the specifications. The Contractor shall submit a detailed explanation of any variances between the listing of SBE subcontractors, vendors and/or suppliers on the subcontractor list and the Contractor's SBE Compliance Report for SBE participation.

No change in SBE subcontractors, vendors and/or suppliers from those SBEs indicated in the SBE Compliance Report will be allowed without prior approval from the Engineer and the Affirmative Action Division. The contractor shall submit in writing to the City of Madison Affirmative Action Division a request to change any SBE citing specific reasons which necessitate such a change. The Affirmative Action Division will use a general test of reasonableness in approving or rejecting the contractor's request for change. If the request is approved, the Contractor will make every effort to utilize another SBE if available. The City will monitor the project to ensure that the actual percentage commitment to SBE firms is carried out.

2.7 SBE Definition and Eligibility Guidelines

A Small Business Enterprise is a business concern awarded certification by the City of Madison. For the purposes of this program a Small Business Enterprise is defined as:

- A. An independent business operated under a single management. The business may not be a subsidiary of any other business and the stock or ownership may not be held by any individual or any business operating in the same or a similar field. In determining whether an entity qualifies as a SBE, the City shall consider all factors relevant to being an independent business including, but not limited to, the date the business was established, adequacy of its resources for the work in which it proposes to involve itself, the degree to which financial, equipment leasing and other relationships exist with other ineligible firms in the same or similar lines of work. SBE owner(s) shall enjoy the customary incidents of ownership and shall share in the risks and profits commensurate with their enjoyment interests, as demonstrated by an examination of the substance rather than form or arrangements that may be reflected in its ownership documents.
- B. A business that has averaged no more than \$4.0 million in annual gross receipts over the prior three year period and the principal owner(s) do not have a personal net worth in excess of \$1.32 million.

Firm and/or individuals that submit fraudulent documents/testimony may be barred from doing business with the City and/or forfeit existing contracts.

SBE certification is valid for one (1) year unless revoked.

SECTION D: SPECIAL PROVISIONS

ANNUAL HORIZONTAL SAWCUTTING OF CONCRETE SIDEWALK AND INCIDENTAL WORK (DISTRICT 1 & 9) - 2019 CONTRACT NO. 8369

It is the intent of these Special Provisions to set forth the final contractual intent as to the matter involved and shall prevail over the Standard Specifications and plans whenever in conflict therewith. In order that comparisons between the Special Provisions can be readily made, the numbering system for the Special Provisions is equivalent to that of the Specifications.

Whenever in these Specifications the term "Standard Specifications" appears, it shall be taken to refer to the City of Madison Standard Specifications for Public Works Construction and Supplements thereto.

SECTION 102.11 BEST VALUE CONTRACTING

This Contract shall be considered a Best Value Contract if the Contractor's bid is equal to or greater than \$62,500 for a single trade contract; or equal to or greater than \$306,000 for a multi-trade contract pursuant to MGO 33.07(7).

SECTION 104 SCOPE OF WORK

The Contractor shall perform repair work primarily throughout the 1st and 9th Aldermanic Districts. A list of approved repair locations and an area map of Aldermanic Districts 1 and 9 have been provided within these Special Provisions for reference. The list, however, is not a final list. Additional locations may be added. Horizontal sawcuts have been marked in the field with a pink line and a white "C". The Contractor shall horizontally sawcut sidewalk to eliminate trip hazards at those locations designated by the Common Council, and as directed by the Engineer.

Additional horizontal sawcutting may be required within the project limits of City of Madison Reconstruction Projects and may be city wide, primarily west of Park Street, as part of the Sidewalk Request Program. The Contractor shall be paid one mobilization to complete the horizontal sawcutting in the 1st and 9th Aldermanic Districts. The Contractor shall be paid one mobilization for each Reconstruction Project that horizontal sawcutting is requested. The Contractor shall be paid one mobilization for each mobilization for each list of locations as part of the Citywide program. If a list of locations and/or a Reconstruction Project can be completed back to back or simultaneously then only one mobilization will be paid.

SECTION 104.3 CHANGES IN THE WORK

The quantities of the items listed in this Contract are estimates only, based upon sawcuts marked in the 1st and 9th Aldermanic Districts and past year's reconstruction and request work. The quantities of the items are subject to change.

The City reserves the right to decrease or increase any of the quantities of the items bid upon without any change in the unit price bid, unless by mutual agreement by both the Contractor and the City.

If the quantity of any item is reduced, such decrease <u>SHALL NOT</u> constitute a claim for damages by the Contractor for loss of anticipated profits, <u>NOR</u> shall the Contractor be compensated for any overhead, equipment, material, and labor charges, or any other costs incurred in the expectation of any quantity of work originally estimated in the Contract.

SECTION 104.4 INCREASE OR DECREASE QUANTITIES

The Contractor shall note that some bid item quantities may increase or decrease based on what is encountered in the field. If the actual field conditions vary from the plan quantity, no additional compensation shall be given for increasing or decreasing quantities. Any overruns shall be paid for under

the appropriate bid item(s) without any penalty or change to the bid item price for the associated bit item. The Contractor shall not be reimbursed for any deletions to the contract. No change to the unit bid price will be allowed for changes to the quantities.

The City reserves the authority to delete or add any number of these systems from the Contract. Should this occur the Contractor shall not be eligible for any additional compensation for the remainder of the systems.

SECTION 104.10 CLEANING UP

Excess concrete, slurry, debris, dust or residue left from sawcutting operations including on adjacent sidewalk and/or property shall be removed immediately.

SECTION 105.12 COOPERATION OF THE CONTRACTOR

The City of Madison has been given to understand that work may be undertaken by others in approximately the same time frame in Districts 1 and 9 as this proposed project. It shall be the Contractor's responsibility to verify this information and subsequent changes in the scheduling of the work by others and to make corrections in his/her construction timetable as required. The Contractor shall coordinate the work under this contract with the work by others stated below.

Sidewalk and curb repair/replacement projects including:

*Horizontal Sawcutting, District 7 (Contract 8370)

*Sidewalk Ordered 2019, Districts 1, 7, and 9 (Contracts 8366 & 8377) *Sidewalk and Curb & Gutter, Citywide Installation and Repair - 2019 (Contracts 8368)

*Public Works Projects in Districts 1 and 9

Projects and/or Streets may be deleted or added to the above list.

SECTION 107.1 PUBLIC CONVENIENCE AND SAFETY

The Contractor shall complete all horizontal sawcutting within the project limits of a Reconstruction project within two weeks of substantial completion of the Reconstruct Project.

The City of Madison shall prepare a list of locations for horizontal sawcutting as part of the Sidewalk Request Program. The Contractor shall have one week to mobilize and begin sawcutting the identified locations and continue working until complete unless other arrangements are made in advance with the City Engineer.

The Contractor shall schedule the operations so as to cause a minimum of interruption, interference or disturbance to the operation of stores, businesses, office buildings, hotels, churches, etc., and to allow access by pedestrians and emergency, delivery and service vehicles at all times.

If sidewalk exists on both sides of any given block, the Contractor shall complete all repairs and reopen the sidewalk on one side of the block before beginning repairs on the opposite side of the block.

The Contractor shall not progress through the Aldermanic District in a random fashion. A single ward of the district shall be completed before moving into another ward unless otherwise directed by the Engineer.

The Contractor shall properly barricade all work areas. Sidewalk repair equipment and all other items incidental to the work shall not be left or stored on the sidewalk or on private property.

Access to all driveways within the project limits shall be maintained whenever possible. During times when work will prevent access to driveways, the Contractor shall notify all residents, a minimum of 48

hours in advance, if vehicular access cannot be provided to their property. All driveway access shall be restored within 2 hours.

Access to commercial driveways shall be maintained at all times unless arrangements are made with the property owner and approved by the Engineer.

The Contractor shall work such overtime as required by the Engineer to meet the above requirements at no additional cost to the City.

Gasoline or diesel operated equipment shall be equipped with mufflers and insulators to minimize noise.

SECTIONS 107.2 <u>PROTECTION AND RESTORATION OF PROPERTY AND PROPERTY</u> <u>MONUMENTS</u>

Care shall be taken not to disturb property irons, sodded areas, and retaining walls on private property.

The Contractor shall take precautions during construction operations not to disfigure, scar, or impair the health of any tree on public or private property.

The Contractor shall also take precautions during sawcutting operations not to disfigure, scar, or impair any surrounding surfaces including but not limited to sidewalk, driveways, roadway, steps, walls and turf or damage any private installations such as sprinkler heads, electric fences, etc.

SECTION 107.6 DUSTPROOFING

The Contractor shall take all necessary steps to control dust arising from operations connected with this contract. When ordered by the Engineer, the Contractor shall dustproof the construction area by using power sweepers and water. Dustproofing shall be incidental with operations connected with this contract.

SECTION 107.7 MAINTENANCE OF TRAFFIC

The contractor shall not close any lanes of traffic at any time.

The work shall be arranged so that there is a minimum of interference with ingress and egress to private property.

On-street parking may be removed by the Contractor to facilitate sidewalk repair and to maintain traffic flow. The Contractor shall notify the Traffic Engineering Department forty-eight (48) hours in advance of proposed parking removal. The Contractor shall obtain from the City and place "No Parking" portables, "No Parking" cardboard signs or meter bags whichever is applicable for the particular street. "No Parking" must be posted in advance of construction.

On streets without time restricted parking, the Contractor shall post said streets at least forty eight (48) hours prior to beginning work with "No Parking" signs legibly marked with the date and time of restricted parking. The Contractor shall notify the Police Department Traffic Bureau at 266-4622 during regular hours or the Police Dispatcher after regular hours stating the construction company name, the contract number, the street or streets posted, the time and date posted, and shall request the police department personnel check the posting.

On streets with time restricted parking, the Contractor shall post said street at least twelve hours prior to beginning work with "No Parking" signs legibly marked with the date and time of restricted parking. The Contractor shall notify the Police Department Traffic Bureau at 266-4622 during regular hours or the Police Dispatcher after regular hours stating the construction company name, the contract number, the street or streets posted, the time and date posted, and shall request the police department personnel check the posting.

On all streets where residential permit parking is allowed, the Contractor shall post said street at least forty-eight (48) hours prior to beginning work with "No Parking" signs legibly marked with the date and time of restricted parking. Residential permit parking zones are indicated with a zone number on a lower corner of the permanent time restriction sign. The Contractor shall notify the Police Department Traffic Bureau at 266-4622 during regular hours or the Police Dispatcher after regular hours stating the construction company name, the contract number, the street or streets posted, the time and date posted, and shall request the police department personnel check the posting.

"No Parking" signs shall be posted a minimum of three (3) feet above curb elevations. If no work is begun on the posted street within two (2) days of the posted start date, the Contractor shall remove the "No Parking" signs and repost the street when ready to begin work on that street.

Traffic control shall consist of furnishing and maintaining all provisions for traffic control in accordance with the Federal Highway Administrations "Manual on Uniform Traffic Control Devices" (MUTCD).

The Contractor shall maintain two-way traffic during the performance of all work covered by the contract.

No work shall occur during peak hour traffic times on collector and arterial streets and as directed by the Engineer. Peak hour traffic times are 7:00 a.m. to 8:30 a.m. and 4:00 p.m. to 5:30 p.m.

Should the Contractor require occupying a lane of traffic during non-peak hours, an electric arrow board and appropriate signing will be required. The cost of the arrow board and signing shall be incidental to this contract.

SECTION 107.9 BARRICADES, WARNING SIGNS AND FLAGMEN

The Contractor shall barricade and light all work areas in accordance with the Federal Highway Administrations "Manual on Uniform Traffic Control Devices" (MUTCD).

Type II barricades shall be used for all work in the sidewalk, drive apron, and curb and gutter area. All costs pertaining to the above work shall be at the Contractors expense.

SECTION 109.2 PROSECUTION OF THE WORK

The Contractor shall begin work for this project on or before **APRIL 15, 2019**. Work shall begin only after the start work letter is received. If it is desirable to begin work before the above mentioned date, the Contractor shall establish a mutually acceptable date with the City Engineer. The Contractor shall limit workdays to 7:00 a.m. to 7:00 p.m.

All work shall be completed on or before **NOVEMBER 29, 2019**.

SECTION 109.3 LIMITATIONS OF OPERATIONS

GRINDING OF SIDEWALKS SHALL NOT BE ALLOWED.

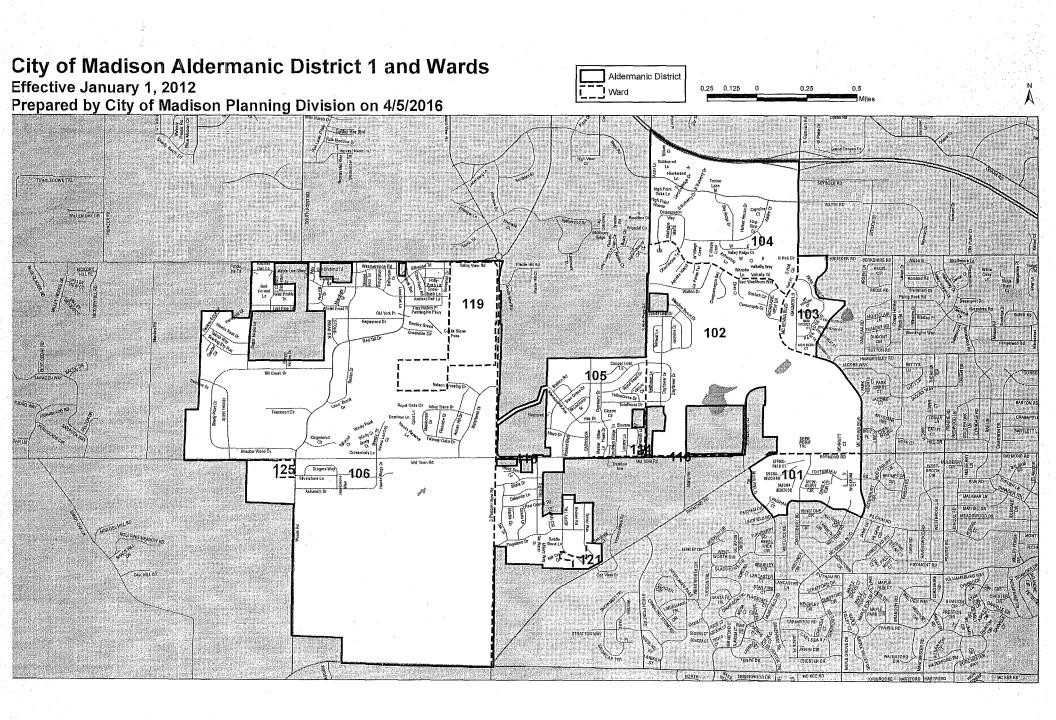
All sidewalk sawcuts started in residential areas shall be completed by the end of the same work day in which they are started. Sidewalk saw cutting through driveways of adjoining business properties shall be completed within two (2) hours.

The Engineer or Inspector may direct horizontal sawcuts at locations other than construction joints. Sawcuts directed by the Engineer or Inspector will be paid for at the unit price bid.

Horizontal sawcutting shall be done by a means that will eliminate any dust. Airborne concrete dust resulting from the cutting process shall be controlled with saw-mounted vacuum hoods. Remaining debris, cuttings, concrete dust and slurry shall be cleaned and removed from the sidewalk surface as well

as surrounding rails, sidewalks, pavement, driveways, landscaping or other objects in the vicinity of work upon completion of each sawcut. This work shall be incidental to operations connected with this contract.

The Contractor shall seed and mat areas disturbed. All restoration, excluding resetting brick pavers shall be incidental to this contract. All debris from the backfilling and seeding operations shall be swept up and removed from the area immediately.



4	Address	Frontage	# of	Comments	Area
	Ancient Oak Ln		Sawcuts		(see ma
	Ancient Oak Ln	·	1	· · · · · · · · · · · · · · · · · · ·	1
	Ancient Oak Ln		2		1
	Ancient Oak Ln		1		1
	Ancient Oak Ln		1		1
	Ancient Oak Ln	Reflection Dr	1	······································	1
	Ancient Oak Ln		2		1
	Ancient Oak Ln		3		1
	Ancient Oak Ln		1		1
	Ancient Oak Ln	·····	2		1
	Ancient Oak Ln		1		1
	Ancient Oak Ln		1		1
	Ashworth Dr	······································	2	2 butterfly	1
	Ashworth Dr		1		1
9322	Ashworth Dr		1		1
	Ashworth Dr		1	top of ramp	1
1705	Autumn Hill Dr		4		1
1706	Autumn Hill Dr		1		1
1709	Autumn Hill Dr		1		1
1710	Autumn Hill Dr		1		1
1713	Autumn Hill Dr		1		1
1714	Autumn Hill Dr		7		1
1717	Autumn Hill Dr		3		1
1721	Autumn Hill Dr		2	1 butterfly	1
1801	Autumn Hill Dr		3		1
1802	Autumn Hill Dr		1		1
1802	Autumn Hill Dr	Royal Oaks	3		1
1805	Autumn Hill Dr		2	1 butterfly	1
1806	Autumn Hill Dr		2		1
1817	Autumn Hill Dr		2	2 butterfly	1
1821	Autumn Hill Dr		4		1
1821	Autumn Hill Dr		1		1
6	Cedar Berry Cir	1	1		1
601 E	Color Peak Rd		1		1
702 W	Color Peak Rd		1		1
9201	Crosswinds Ln		1	by hawks landing corner	1
9201	Crosswinds Ln	Hawks Ridge Dr	3	by hydrant, Crosswinds apt bldg	1
9213	Crosswinds Ln	Mid Town Rd	1	open lot west of Condos	1
9411	Dregers Way		1		1
9450	Dregers Way	Mid Town Rd	2	near mid-block crosswalk	1
9508	Dregers Way	<u> </u>	1		1
9520	Dregers Way		2	······································	1
9526	Dregers Way		3		1
9532	Dregers Way		1	· · · · · · · · · · · · · · · · · · ·	1
9538	Dregers Way		1	······································	1
9543	Dregers Way		5		1
9544	Dregers Way		1		1
9550	Dregers Way	l	1		1
9102	Eaglewood Dr	Lone Oak Ln	1		1
9114	Eaglewood Dr		1		11
9302	Eaglewood Dr		2		1
9306	Eaglewood Dr		2		
9314	Eaglewood Dr	+	2		1
9402	Eaglewood Dr		1		1
8702	Fairway Oaks Dr		2		1
8801	Fairway Oaks Dr		1		1
8809	Fairway Oaks Dr		1	Hawke Wends Conden	1
1101	Feather Edge Dr		1	Hawks Woods Condos	1
1202	Feather Edge Dr	Red Tell D-	1	By Depitery Organ internettion	1
2	Greenside Cir	Red Tail Dr	2	By Bentley Green intersection	1
9	Greenside Cir	+	1		1
1905	Hawk Stone Way	Mid Town Dd	1	across from 9001 midtown	1
1	Hawks Landing Cir	Mid Town Rd	2	across from 9001 midtown	1
1	Hawks Landing Cir	Mid Town Rd	1	near Hawks Landing corner	1
18	Hawks Landing Cir		1		1
38	Hawks Landing Cir		1		1
42 1902	Hawks Landing Cir		1		1
	Hawks Ridge Dr		1		1
1913	Hawks Ridge Dr		2		1
1602	Hidden Hill Dr				1
1721	Hidden Hill Dr		1		1
1725	Hidden Hill Dr		2 1		1
1729 · 1805	Hidden Hill Dr				
1800	Hidden Hill Dr	1	2	1	1

· · ·			SAWCHTS	- CONTRACT #8369	
	Address	Frontage	# of	Comments	Area
9402	Hill Creek Dr	Red Tail Dr	Sawcuts 1		(see map 1
9402	Hill Creek Dr		1	· · · · · · · · · · · · · · · · · · ·	
9417	Hill Creek Dr		1		1
9418	Hill Creek Dr		2		1
9506	Hill Creek Dr		1		1
9509	Hill Creek Dr		1		1
9518 9602	Hill Creek Dr		2		
9602	Hill Creek Dr Hill Creek Dr		1		
9805	Hill Creek Dr		1		1
9818	Hill Creek Dr		1		1
9821	Hill Creek Dr		1		1
8914	Hollybush Ln		. 1		1
8921	Hollybush Ln		1	· · · · · · · · · · · · · · · · · · ·	1
	Kings Wood Cir			· · · · · · · · · · · · · · · · · · ·	1
9 9309 -	Lawn Brook Dr		2		
602	Lone Oak Ln	Valley View Rd	1	Between Lone Oak Ln and Redan Dr	
631	Lone Oak Ln		1		1
729	Lone Oak Ln		1		1
802	Lone Oak Ln	Ancient Oak Ln	11	by city pond	1
9341	Lost Pine Trl		1	· · · · · · · · · · · · · · · · · · ·	1
9414 9523	Lost Pine Tri		1	· · · · · · · · · · · · · · · · · · ·	
9523 1801	Maplecrest Dr		1		
1802	Maplecrest Dr		1	by 1806 bidg	1
1802	Maplecrest Dr		3	Hawks Reserve Condos	1
1802	Maplecrest Dr		11	Hawks Reserve Condos bldg 9001	1
1805	Maplecrest Dr		3		1
1809	Maplecrest Dr		2		1
1813 1817	Maplecrest Dr Maplecrest Dr	Pineview Dr	4		1
1817	Maplecrest Dr		3		1
802	Moonlight Trl		1		1
8701	Nelson Crossing		2		1
8702	Nelson Crossing		5		1
8705	Nelson Crossing		5		1
8810 8813	Nelson Crossing		2		1
8817	Nelson Crossing Nelson Crossing		1		
8861	Nelson Crossing		3		1
617	Overlook Run	· .	2		1
9001	Pine Hollow Pl		1		1
9032	Pine Hollow Pl		1	· · · · · · · · · · · · · · · · · · ·	1
9033	Pine Hollow PI		1		1
9033 1801	Pine Hollow Pl Pineview Dr		1		1
1802	Pineview Dr		6	1 butterfly	
1810	Pineview Dr		2		1
1814	Pineview Dr		2		1
1816	Pineview Dr		1		1
1106	Red Tail Dr	·	1	·	1
1109	Red Tail Dr		1 1	<u> </u>	1
<u>1110</u> 1114	Red Tail Dr Red Tail Dr		1	· · · · · · · · · · · · · · · · · · ·	1
1130	Red Tail Dr		1	· · · · · · · · · · · · · · · · · · ·	1
1138	Red Tail Dr		1		1
1145	Red Tail Dr		3		1
1205	Red Tail Dr		1		1
1317	Red Tail Dr		2		1
1401	Red Tail Dr		1		
1410 1506	Red Tail Dr Red Tail Dr		1		1
1513	Red Tail Dr		1	· · · · · · · · · · · · · · · · · · ·	-1
1602	Red Tail Dr		1		
1605	Red Tail Dr		1		1
1606	Red Tail Dr		1		1
1610	Red Tail Dr		11		1
1613	Red Tail Dr		1		1
1802	Red Tail Dr		1		1
1805	Red Tail Dr	Mid Tourn Dd	1	1 by electrical box 2 at midbles's me	1
1901 1901	Red Tail Dr Red Tail Dr	Mid Town Rd Mid Town Rd	2	1 by electrical box, 2 at midblock-ramp at corner	1
1901	Red Tail Dr	Mid Town Rd	2	across from Ashworth Dr intersection	1
			1 4		

			# of	- CONTRACT #8369	Λ
	Address	Frontage	# of Sawcuts	Comments	Area (see mar
801	Redan Dr	Ancient Oak Ln	1	school by Rung Way intersection	1
1302	Redan Dr		1		1
1305	Redan Dr		1		1
1309	Redan Dr		1		1
1314	Redan Dr		2		1
1318	Redan Dr		2		1
8701	Royal Oaks Dr	Waterbend Dr	1		1
8806	Royal Oaks Dr		1		1
8810	Royal Oaks Dr		2	a manue commente commente matrice	1
8818	Royal Oaks Dr		1		1
8906	Royal Oaks Dr		1		1
8909	Royal Oaks Dr		1		1
9621	Shadow Wood Dr		1		1
9629	Shadow Wood Dr		1	······································	1
9705	Shadow Wood Dr		1		1
9709	Shadow Wood Dr		1		1
9710	Shadow Wood Dr		3		1
		· · · · · · · · · · · · · · · · · · ·	2		
9713	Shadow Wood Dr			<u>}</u>	1
9718	Shadow Wood Dr		1		1
9725	Shadow Wood Dr		1		1
9805	Shadow Wood Dr				1
9813	Shadow Wood Dr		2	······································	1
9814	Shadow Wood Dr		1		1
1706	Shady Point Dr		1		1
1710	Shady Point Dr		2	· · · · · · · · · · · · · · · · · · ·	1
1718	Shady Point Dr		1		1
1801	Shady Point Dr		1		1
1813	Shady Point Dr		2		1
1829	Shady Point Dr		1		1
1833	Shady Point Dr		3		1
8817	Silkwood Trl		2		1
8823	Silkwood Trl		1		1
9018	Silkwood Trl	1	1		1
9101	Silverstone Ln		1		1
9206	Silverstone Ln		2		1
9216	Silverstone Ln		1	······································	1
9306	Silverstone Ln		1	· · · · · · · · · · · · · · · · · · ·	1
9316	Silverstone Ln	Hawk Stone Way	1	Aspen Hill Apt.	1
9329	Silverstone Ln	,,	1		1
9409	Silverstone Ln		1		1
9417	Silverstone Ln		1		1
9509	Silverstone Ln		1	······································	1
9517	Silverstone Ln		1		1
9541	Silverstone Ln		1		1
9557			1		
	Silverstone Ln				1
9565	Silverstone Ln			······································	
8906	Snowberry Ln			<u>}</u>	1
8913	Snowberry Ln		1	· · · · · · · · · · · · · · · · · · ·	1
8922	Snowberry Ln		1		
9801	Soaring Sky Run		1		
9805	Soaring Sky Run		2		1
9806	Soaring Sky Run		1		1
9809	Soaring Sky Run		1		1
9813	Soaring Sky Run		1		1
9816	Soaring Sky Run		1	1	1
9817	Soaring Sky Run		2		1
9822	Soaring Sky Run		1		1
9826	Soaring Sky Run		2		1
9829	Soaring Sky Run		1		1
9906	Soaring Sky Run		1		1
1002	Stone briar Dr		4	2 butterfly	1
	Stone briar Dr		1		1
1005	Stone briar Dr		1	· ·	1
1105			3		1
1102	Stone briar Dr		1		1
1102 1105	Stone briar Dr	Hollybush Ln		1	1
1102 1105 702	Sundance Dr	Hollybush Ln Snowberry Ln			
1102 1105 702 720	Sundance Dr Sundance Dr	Hollybush Ln Snowberry Ln	2		
1102 1105 702 720 731	Sundance Dr Sundance Dr Sundance Dr		2		1
1102 1105 702 720 731 9802	Sundance Dr Sundance Dr Sundance Dr Talons Way		2 2 2 2	buttorfly	1
1102 1105 702 720 731 9802 9806	Sundance Dr Sundance Dr Sundance Dr Talons Way Talons Way		2 2 2 1	butterily	1 1 1
1102 1105 702 720 731 9802 9806 9810	Sundance Dr Sundance Dr Sundance Dr Talons Way Talons Way Talons Way		2 2 2 1 3		1 1 1 1
1102 1105 702 720 731 9802 9806 9810 9814	Sundance Dr Sundance Dr Sundance Dr Talons Way Talons Way Talons Way Talons Way		2 2 2 1 3 1	butterfly_butterfly_b	1 1 1 1 1
1102 1105 702 720 731 9802 9806 9810 9814 9917	Sundance Dr Sundance Dr Sundance Dr Talons Way Talons Way Talons Way Talons Way Talons Way		2 2 2 1 3 1 1		1 1 1 1 1 1 1 1
1102 1105 702 720 731 9802 9806 9810 9814	Sundance Dr Sundance Dr Sundance Dr Talons Way Talons Way Talons Way Talons Way		2 2 2 1 3 1		1 1 1 1 1

		DISTRICT 1	SAWCIITS	- CONTRACT #8369	
· · · ·	Address	Frontage	# of	Comments	Area
9606	Tiercel Dr		Sawcuts		(see map
1601	Waterbend Dr		3	County M intersection by cart path	1
1706	Waterbend Dr		1		1
1713	Waterbend Dr		1		11
1714	Waterbend Dr		2		1 [.]
1717	Waterbend Dr		1		1
1718	Waterbend Dr		1	· · · · · · · · · · · · · · · · · · ·	· 1
1805	Waterbend Dr Waterbend Dr		- 1		1
1810 1814	Waterbend Dr Waterbend Dr	· · · · · · · · · · · · · · · · · · ·	3		
1817	Waterbend Dr		2		1
1821	Waterbend Dr		1		1
1822	Waterbend Dr		1		1
1829	Waterbend Dr		3		1
1905	Waterbend Dr		1	next to path and pond	1
1906	Waterbend Dr	Mid Town Rd	1	west of Waterbend by hydrant	1
9310	Winter Frost Pl	· · · · ·	1 -	·····	1
9321	Winter Frost Pl		1		1
9322	Winter Frost Pl		1		1
2210 2329	Bedner Rd Bedner Rd		1		2
2329	Bedner Rd		1	+	2
2338	Bedner Rd		1		2
2338	Bedner Rd	Flagstone Dr	1		· 2
8103	Blakton Rd		2		2
8141	Blakton Rd		1		2
8154	Blakton Rd		1		2_
8121	Broadmoor St		2		2
8125	Broadmoor St		1		2
8128	Broadmoor St		1		2
8129 8142	Broadmoor St		1 2		2
8142 1701	Broadmoor St Carns Dr		3		2
1703	Cams Dr	+	2	1 butterfly	2
1707	Carns Dr	····	1	1 butterfly	2
1711	Carns Dr		1		2
1715	Cams Dr		2		2
1813	Carns Dr		2		2
1901	Cams Dr		2		2
1902	Cams Dr	Deuba D-	1		2
<u>1</u> 7810	Classic Cir	Dewberry Dr	2	· · · · · · · · · · · · · · · · · · ·	2
7810	Copper Leaf Tri Copper Leaf Tri		2	2 butterfly	2
7819	Copper Leaf Trl		3		2
7822	Copper Leaf Trl		1		2
7825	Copper Leaf Trl		1		2
7826	Copper Leaf Trl		1		2
7830	Copper Leaf Trl		3		2
1302	Dewberry Dr		2		22
1308	Dewberry Dr		1		2
1324	Dewberry Dr		1	· · · · · · · · · · · · · · · · · · ·	2
1327 1328	Dewberry Dr Dewberry Dr		2		2
1328	Dewberry Dr		1		2
1406	Dewberry Dr	· · · · · · · · · · · · · · · · · · ·	1 1	· · · · · · · · · · · · · · · · · · ·	2
1410	Dewberry Dr		1		2
1616	Dewberry Dr		3		2
1701	Dewberry Dr	i	2		2
1703	Dewberry Dr		2		2
1707	Dewberry Dr		1		2
1716	Dewberry Dr		1		2
1807	Dewberry Dr		2		2
1812	Dewberry Dr		1		2
1903 1907	Dewberry Dr Dewberry Dr		2		2
8301	Dolomite Ln		4		2
8302	Dolomite Ln		2	<u> </u>	2
8305	Dolomite Ln		2		2
8306	Dolomite Ln		1		2
8329	Dolomite Ln		1		2
8330	Dolomite Ln		3		2
8333	Dolomite Ln		2		2
8334	Dolomite Ln		1	· · · · · · · · · · · · · · · · · · ·	2
0004			1		2

				- CONTRACT #8369	۸
	Address	Frontage	# of Sawcuts	Comments	Area (see map
8414	Dolomite Ln		3	······································	2
8417	Dolomite Ln		1		2
5	Ethan Cir		1		2
8107	Flagstone Dr		1		2
8203	Flagstone Dr		2	top ramp	2
8259	Flagstone Dr		1		2
8314	Flagstone Dr		2		2
8325	Flagstone Dr	···	2	1 butterfly, park	2
			2	T batterily, park	2
	High Point Rd				
	High Point Rd		1		2
	High Point Rd		4	west side from Starr Grass Dr to Twin Flower Dr	2
	High Point Rd		3		2
2209	Jeffy Trl	Red Granite Rd	1	······································	2
2301	Jeffy Trl		1	spectrum and a second s	2
2309	Jeffy Trl		1		2
2322	Jeffy Trl		1		2
2325	Jeffy Trl		1		2
2329	Jeffy Tri		1		2
2337	Jeffy Tri		1		2
2338	Jeffy Tri		1 .	· · · · · · · · · · · · · · · · · · ·	2
2405	Jeffy Trl		1		2
2417	Jeffy Trl		1		2
4	Mansion Hill Ave		1		2
8101	Mansion Hill Ave				2
~~~~~~~~~~~~~~~~~~~~~~~~~~~~~~~~~~~~~~			1	······································	2
8107	Mansion Hill Ave				
8110	Mansion Hill Ave		1		2
8133	Mansion Hill Ave		1	······································	2
8203	Mansion Hill Ave		1		2
8217	Mansion Hill Ave		2		2
8218	Mansion Hill Ave		2	· · · · · · · · · · · · · · · · · · ·	2
8314	Mansion Hill Ave		2		2
8317	Mansion Hill Ave		2		2
8318	Mansion Hill Ave		1		2
8318	Mansion Hill Ave		1		2
2	Marble Cir	Red Granite Rd	3		2
2006	Mica Rd		1		2
2009	Mica Rd		1		2
2013	Mica Rd		1		2
2014	Mica Rd		1		2
2017	Mica Rd		1		2
2018	Mica Rd		2	· · · · · · · · · · · · · · · · · · ·	2
	Mica Rd		2		2
2021	and the second				
2101	Mica Rd		1		2
2105	Mica Rd		1		2
2209	Mica Rd		2		2
2301	Mica Rd		3		2
2302	Mica Rd	Red Granite Rd	2	· · · · · · · · · · · · · · · · · · ·	2
2306	Mica Rd		1		2
2309	Mica Rd		3		2
2310	Mica Rd		1		2
2321	Mica Rd		1		2
2333	Mica Rd		1		2
2334	Mica Rd		1		2
2337	Mica Rd	<u> </u>	2		2
2338	Mica Rd		1		2
2342	Mica Rd		1		2
2302	Quartz Ln	Red Granite Rd	2		2
2302	Quartz Ln		1	· · · · · · · · · · · · · · · · · · ·	2
2305	Quartz Ln		1		2
2306	Quartz Ln				2
2310	Quartz Ln		3		2
2318	Quartz Ln		1		2
2330	Quartz Ln		1		2
2338	Quartz Ln		1	· · · · · · · · · · · · · · · · · · ·	2
2362	Quartz Ln	Flagstone Dr	3		2
8302	Red Granite Rd		1		2
8313	Red Granite Rd		2		2
8322	Red Granite Rd		3		2
8402	Red Granite Rd		3		2
8402	Red Granite Rd			1 butterfly	2
			2	r seatony	2
8410	Red Granite Rd			1 butto fly	
8422	Red Granite Rd		1	1 butterfly	2
7902	Ritz Dr		3		2
7904	Ritz Dr	1	1	1	2

			SAWCHTS	- CONTRACT #8369	
	Address	Frontage	# of	Comments	Area
		Fiolitage	Sawcuts	···	(see map
1722 8301	Sawtooth Ln Shale Dr		2	vacant lot, across from 1725	2
8317	Shale Dr		2		2
8401	Shale Dr		2		2
8406	Shale Dr		1		2
8410	Shale Dr		3		2
8413 - 8417	Shale Dr Shale Dr		3	· · · · · · · · · · · · · · · · · · ·	2
8418	Shale Dr	+	2	2 butterfly	2
8421	Shale Dr		4	1 butterfly	2
8502	Shale Dr		1	1 butterfly	2
8506	Shale Dr		3	· · ·	2
1701	Southern Ridge Trl	+	1		2
1723 7805	Southern Ridge Trl Starr Grass Dr		1 2		2
7806	Starr Grass Dr		. 1		2
7809	Starr Grass Dr		1		2
7818	Starr Grass Dr		1		2
7822	Starr Grass Dr		1	·	2
7826	Starr Grass Dr Starr Grass Dr		2		2
7830 7833	Starr Grass Dr		1.		2
7834	Starr Grass Dr	1	2	······································	2
7842	Starr Grass Dr		2		2
7849	Starr Grass Dr		11		2
7850	Starr Grass Dr		1		2
7857 7862	Starr Grass Dr		1		2
7865	Starr Grass Dr Starr Grass Dr		1		2
8002	Starr Grass Dr		7		2
8021	Starr Grass Dr		1		2
8234	Starr Grass Dr	McDowell Dr	2	1 butterfly	2
2102	Taic Tri	Shale Dr	5		. 2
2110 2202	Talc Trl Talc Trl		21		2
2202	Talc Trl		1		2
2301	Talc Trl	Red Granite Rd	1		2
2302	Talc Tri		2		2
2309	Talc Trl		1		2
2317	Taic Tri		2		2
2333 2334	Talc Trl Talc Trl	Flagstone Dr	8		2
7838	Tradition Ave	Dewberry Dr	2		2
2326	Trevor Way		1		2
2331	Trevor Way	·	11		2
2401	Trevor Way	·	1		2
2427 7801	Trevor Way Twinflower Dr	S. High Point	1 2	·····	2
7853	Twinflower Dr		1		2
7861	Twinflower Dr	<u> </u>	1		2
7865	Twinflower Dr		2		2
1310	Waldorf Blvd		1		2
1315	Waldorf Blvd Waldorf Blvd	<u> </u>	2	· · · · · · · · · · · · · · · · · · ·	2
1331 1333	Waldorf Blvd	<u> </u>	1		2
1422	Waldorf Blvd	1	2		2
1506	Waldorf Blvd		1		2
1509	Waldorf Blvd	ļ	11		2
1622	Waldorf Blvd		1		2
1625 1716	Waldorf Blvd Waldorf Blvd	<u> </u>	2		2
1723	Waldorf Blvd		1 1		2
1736	Waldorf Blvd	Mayo Dr	2	· · · · · · · · · · · · · · · · · · ·	2
1859	Waldorf Blvd		1		2
8206	Waldorf Blvd	McDowell Dr	2		2
8234	Waldorf Blvd	McDowell Dr	1	· · · · · · · · · · · · · · · · · · ·	2
7801 7809	Wood Reed Dr Wood Reed Dr	· · · · · · · · · · · · · · · · · · ·	6	<u> </u>	2
7809	Wood Reed Dr	S. High Point	2		2
7813	Wood Reed Dr	S. High Point	1		2
7825	Wood Reed Dr		2		2
7828	Wood Reed Dr		1.		2
7829	Wood Reed Dr	<u></u>	2		2
7832	Wood Reed Dr Wood Reed Dr		1 1		2

		1	# of	- CONTRACT #8369	Area
	Address	Frontage	# of Sawcuts	Comments	Area (see map
7841	Wood Reed Dr		1		2
7841	Wood Reed Dr		1		2
7848	Wood Reed Dr		1		2
7849	Wood Reed Dr		2	1 butterfly	2
7852	Wood Reed Dr		1		2
7868	Wood Reed Dr	1	1		2
7869	Wood Reed Dr		1	- managed and a summer of the second se	2
7872	Wood Reed Dr		1		2
7873	Wood Reed Dr		1	······································	2
7876	Wood Reed Dr		1	······································	2
7877	Wood Reed Dr		1	······································	
					2
7880	Wood Reed Dr		2	······································	2
7881	Wood Reed Dr		2	· · · · · · · · · · · · · · · · · · ·	2
7884	Wood Reed Dr	Dewberry Dr	3		2
7884	Wood Reed Dr		1		2
1501	Yellowcress Dr		1		2
1502	Yellowcress Dr	Wood Reed Dr	2		2
1510	Yellowcress Dr		1		2
1517	Yellowcress Dr		1		2
1518	Yellowcress Dr		1		. 2
1521	Yellowcress Dr		1		2
1526	Yellowcress Dr		2	······································	2
1530	Yellowcress Dr	1	1	· · · · · · · · · · · · · · · · · · ·	2
2	Apostle Island	New Washburn Way	1		3
1402	Beliflower Ln		3		3
1402	Bellflower Ln	+	1		
		+		· · · · · · · · · · · · · · · · · · ·	
1425	Bellflower Ln	+	1		3
1433	Bellflower Ln	+	1		3
1437	Bellflower Ln	1	1		3
1446	Bellflower Ln		1		3
1453	Bellflower Ln		3		3
1454	Bellflower Ln		2		3
1466	Bellflower Ln		2		3
2110	Canterbury Rd		1		3
2114	Canterbury Rd		1		3
2118	Canterbury Rd		1		3
2206	Canterbury Rd	1	1		3
2214	Canterbury Rd		1		3
1	Chautauqua Trl		3	2 butterfly	3
2	Chautauqua Trl		2		3
1	Chequamegon Bay	New Washburn Way	1		3
	Chequamegon Bay	INEW WASHDUILI WAY	2		
1	······································				3
2	Chequamegon Bay	11 14/ 1/ 14/	3	······································	3
2	Chequamegon Bay	New Washburn Way	11		3
10	Chequamegon Bay		2	1 butterfly	3
17	Chequamegon Bay		4	1 butterfly	3
18	Chequamegon Bay		2		3
26	Chequamegon Bay		1		3
41	Chequamegon Bay		2	1 butterfly	3
42	Chequamegon Bay		1		3
49	Chequamegon Bay		4	1 butterfly	3
58	Chequamegon Bay		5 -		3
1	Comucopia Ct	Morraine View Dr	4		3
801	Dandaneau Tri	Kottke Dr	5		3
801	Dandaneau Trl	1	1	· · · · · · · · · · · · · · · · · · ·	3
802	Dandaneau Trl		1	· · · · · · · · · · · · · · · · · · ·	3
			2	1 buttorfly	
805	Dandaneau Trl	Tuiploof ! =		1 butterfly	3
1214	Dayflower Dr	Twinleaf Ln	1		3
1217	Dayflower Dr		2	·	3
1218	Dayflower Dr		1		3
1221	Dayflower Dr		1		3
1226	Dayflower Dr		2	· · · · · · · · · · · · · · · · · · ·	3
1230	Dayflower Dr		1		3
1233	Dayflower Dr		2		3
1234	Dayflower Dr		1		3
1204	Dayflower Dr		1		3
1242	Dayflower Dr		3		3
1242			3		3
1242 1250					
1242 1250 1253	Dayflower Dr				
1242 1250 1253 1254	Dayflower Dr Dayflower Dr		1		3
1242 1250 1253 1254 1429	Dayflower Dr Dayflower Dr Dayflower Dr		1		3
1242 1250 1253 1254 1429 1430	Dayflower Dr Dayflower Dr Dayflower Dr Dayflower Dr Dayflower Dr		1 1 1		3
1242 1250 1253 1254 1429 1430 1434	Dayflower Dr Dayflower Dr Dayflower Dr Dayflower Dr Dayflower Dr Dayflower Dr		1 1 1 1		3 3· 3
1242 1250 1253 1254 1429 1430	Dayflower Dr Dayflower Dr Dayflower Dr Dayflower Dr Dayflower Dr		1 1 1		3

1         2           9         1           26         1           34         1           34         1           1001         0           1001         0           1001         0           1002         0           1017         0           1018         0           1017         0           1114         0           1114         0           1124         0           638         5           638         5           638         5           700         5           734         5           901         5           901         5           917         5           917         5           917         5           917         5	Address Elver Ct Elver Ct Elver Ct Elver Ct Elver Ct Elver Ct Elver Ct Elver Ct Elver Ct Garmon Ln Garmon Ln	Frontage	# of Sawcuts 2 4 2 9 1 1 1 3 3 3 1 3 2 1 1 1 1 1	CONTRACT #8369      Comments      I butterfly      by bldg 6953      by bldg 6951      by bldg 6935      by bldg 1017      1      butterfly	Area (see map 3 3 3 3 3 3 3 3 3 3 3 3 3 3 3 3 3 3 3
2         17           9         1           17         1           26         1           34         1           1001         0           1001         0           1001         0           1001         0           1002         0           1015         0           1017         0           1018         0           1017         0           1018         0           1019         0           10117         0           1015         0           1015         0           10117         0           10125         0           1114         0           638         0           638         0           638         0           700         0           732         0           901         0           901         0           917         0           917         0           917         0           917         0	Elver Ct Elver Ct Elver Ct Elver Ct Elver Ct Elver Ct Gammon Ln Gammon Ln	S. Gammon Rd	2 4 2 9 1 1 1 3 3 2 1 3 2 1 1 1	1 butterfly public path between 26/42 backside next to 26 by bldg 6953 by bldg 6951 by bldg 6935 by bldg 6935	3 3 3 3 3 3 3 3 3 3 3 3 3 3 3 3 3 3
9         1           26         1           34         1           34         1           34         1           1001         0           1001         0           1001         0           1002         0           1002         0           1002         0           1017         0           1017         0           1018         0           1017         0           1018         0           1017         0           1018         0           1017         0           1018         0           10125         0           1114         0           1114         0           638         0           638         0           638         0           638         0           901         0           901         0           901         0           917         0           917         0           917<<0         0           917<<0         0	Elver Ct Elver Ct Elver Ct Elver Ct Elver Ct Gammon Ln Gammon Ln	S. Gammon Rd	2 4 2 9 1 1 1 3 3 3 1 3 2 1 1	public path between 26/42 backside next to 26 by bldg 6953 by bldg 6951 by bldg 6935 by bldg 6935	3 3 3 3 3 3 3 3 3 3 3 3 3 3 3
17         17           26         1           34         1           1001         0           1001         0           1001         0           1001         0           1002         0           1001         0           1002         0           1001         0           1002         0           10102         0           1015         0           1017         0           1017         0           1018         0           1017         0           1114         0           1114         0           638         5           638         5           638         5           638         5           638         5           901         5           901         5           901         5           917         5           917         5           917         5           917         5	Elver Ct Elver Ct Elver Ct Elver Ct Gammon Ln Gammon Ln	S. Gammon Rd	4 2 9 1 1 3 3 3 1 3 2 1 1	public path between 26/42 backside next to 26 by bldg 6953 by bldg 6951 by bldg 6935 by bldg 6935	3 3 3 3 3 3 3 3 3 3 3 3
26         1           34         1           34         1           1001         0           1001         0           1002         0           1002         0           1002         0           1001         0           1002         0           1017         0           1017         0           1018         0           10125         0           1116         0           1114         0           638         5           638         5           638         5           700         5           701         5           901         5           901         5           901         5           917         5           917         5           917         5           917         5	Elver Ct Elver Ct Elver Ct Gammon Ln Gammon Rd	S. Gammon Rd	2 9 1 1 3 3 1 3 2 1 1 1	public path between 26/42 backside next to 26 by bldg 6953 by bldg 6951 by bldg 6935 by bldg 6935	3 3 3 3 3 3 3 3 3 3 3
34         1           34         1           1001         0           1001         0           1001         0           1001         0           1002         0           1015         0           1017         0           1018         0           1017         0           1018         0           1017         0           1018         0           1017         0           1018         0           1019         0           10125         0           1114         0           638         0           638         0           638         0           638         0           638         0           700         0           901         0           901         0           901         0           917         0           917         0           917         0           917         0           917         0	Elver Ct Elver Ct Garmon Ln Gammon Ln Garmon Rd Garmon Rd	S. Gammon Rd	9 1 1 3 3 1 3 2 1 1 1	public path between 26/42 backside next to 26 by bldg 6953 by bldg 6951 by bldg 6935 by bldg 6935	3 3 3 3 3 3 3 3 3 3
34         1           1001         0           1001         0           1001         0           1001         0           1002         0           1015         0           1017         0           1017         0           1017         0           1018         0           1019         0           10117         0           1018         0           1019         0           1114         0           638         5           638         5           638         5           700         5           701         5           901         5           901         5           901         5           917         5           917         5           917         5           917         5	Elver Ct Gammon Ln Gammon Ln	S. Gammon Rd	1 1 3 3 1 3 2 1 1 1	backside next to 26 by bldg 6853 by bldg 6851 by bldg 6935 by bldg 6935	3 3 3 3 3 3 3 3
1001         0           1001         0           1001         0           1002         0           1001         0           10102         0           1015         0           1017         0           1018         0           1017         0           1018         0           1014         0           1114         0           1124         0           1134         0           638         5           638         5           638         5           638         5           638         5           638         5           638         5           700         5           732         5           734         5           901 <t<5< td="">           901         5           917         5           917         5           917         5</t<5<>	Gammon Ln Gammon Ln	S. Gammon Rd	1 1 3 1 3 1 3 2 1 1 1	by bldg 6953 /by bldg 6951 /by bldg 6935 /by bldg 1017	3 3 3 3 3 3 3
1001         0           1001         0           1002         0           1002         0           10102         0           10102         0           1015         0           1017         0           1018         0           1017         0           1018         0           1017         0           1114         0           1114         0           1114         0           1114         0           1114         0           638         5           638         5           638         5           700         5           701         5           901         5           901         5           901         5           917         5           917         5           917         5           917         5	Gammon Ln Gammon Ln	S. Gammon Rd	1 3 1 3 2 1 1 1	by bldg 6951 by bldg 6935 by bldg 1017	3 3 3 3 3
1001         0           1002         0           1002         0           10102         0           1015         0           1017         0           1018         0           10125         0           1014         0           1114         0           1114         0           1114         0           1114         0           638         5           638         5           638         5           700         5           701         5           901         5           901         5           901         5           917         5           917         5           917         5           917         5	Gammon Ln Gammon Rd	S. Gammon Rd	3 3 1 3 2 1 1	by bldg 6935 by bldg 1017	3 · 3 3
1002         0           1002         0           1002         0           1017         0           1017         0           1017         0           1018         0           10125         0           1115         0           1114         0           638         S           638         S           638         S           700         S           700         S           700         S           901         S           901         S           901         S           901         S           917         S           917         S           917         S           917         S           917         S	Gammon Ln Gammon Rd Gammon Rd	S. Gammon Rd	3 1 3 2 1 1 1	by bldg 1017	· <u>3</u> 3
1002         0           1015         0           1017         0           1017         0           1017         0           1018         0           1017         0           1018         0           1018         0           10125         0           1114         0           1114         0           1114         0           638         5           638         5           638         5           700         5           732         5           734         5           901         5           901         5           917         5           917         5           917         5           917         5           917         5	Gammon Ln Gammon Ln Gammon Ln Gammon Ln Gammon Ln Gammon Ln Gammon Ln Gammon Ln Gammon Ln Gammon Rd Gammon Rd	S. Gammon Rd	1 3 2 1 1		3
1015         0           1017         0           1017         0           1017         0           1017         0           1018         0           1025         0           11025         0           1114         0           1114         0           1114         0           1114         0           638         5           638         5           638         5           700         5           700         5           734         5           901         5           901         5           917         5           917         5           917         5           917         5           917         5	Gammon Ln Gammon Ln Gammon Ln Gammon Ln Gammon Ln Gammon Ln Gammon Ln Gammon Ln Gammon Rd Gammon Rd		3 2 1 1		
1017         0           1017         0           1018         0           1025         0           1025         0           114         0           114         0           114         0           114         0           114         0           114         0           114         0           1124         0           638         5           638         5           638         5           638         5           700         5           700         5           734         5           901         5           901         5           901         5           917         5           917         5           917         5           917         5           917         5	Gammon Ln Gammon Ln Gammon Ln Gammon Ln Gammon Ln Gammon Ln Gammon Ln Gammon Rd Gammon Rd		2 1 1	1 butterfly	
1017         0           1018         0           1018         0           10125         0           1114         0           1114         0           1114         0           1114         0           1114         0           1114         0           1114         0           1114         0           1114         0           1114         0           1114         0           638         5           638         5           700         5           700         5           732         5           734         5           901         5           901         5           917         5           917         5           917         5           917         5           917         5	Gammon Ln Gammon Ln Gammon Ln Gammon Ln Gammon Ln Gammon Ln Gammon Rd Gammon Rd		1		3
1025         (1           1114         (1           1115         (1           1114         (1           1114         (1           1114         (1           1114         (1           1114         (1           638         (1           638         (1           638         (1           638         (1           638         (1           638         (1           638         (1           638         (1           638         (1           638         (1           638         (1           638         (1           700         (1           717         (1           917         (1           917         (1           917         (1           917         (1           917         (1           917         (1           917         (1           917         (1	Gammon Ln Gammon Ln Gammon Ln Gammon Ln Gammon Rd Gammon Rd			J	3
1114         (1114)           1115         (1124)           11124         (1134)           638         (1134)           638         (1134)           638         (1134)           638         (1134)           638         (1134)           638         (1134)           638         (1134)           638         (1134)           638         (1134)           638         (1134)           638         (1134)           638         (1134)           700         S           701         S           901         S           901         S           917         S           917         S           917         S           917         S           917         S	Gammon Ln Gammon Ln Gammon Ln Gammon Rn Gammon Rd Gammon Rd			· · · · · · · · · · · · · · · · · · ·	- 3
1115         (1           1124         (1           638         (1           638         (1           638         (1           638         (1           638         (1           700         (1           700         (1           700         (1           700         (1           732         (1           734         (1           901         (1           901         (1           917         (1           917         (1           917         (1           917         (1           917         (1           917         (1           917         (1)	Gammon Ln Gammon Ln Gammon Rd Gammon Rd		1		3
1124         (1           1134         (1           638         S           638         S           638         S           638         S           700         S           700         S           700         S           700         S           732         S           734         S           901         S           901         S           917         S           917         S           917         S           917         S	Gammon Ln Gammon Ln Gammon Rd Gammon Rd		1		3
1134         (1)           638         S         (2)           638         S         (2)           638         S         (2)           638         S         (2)           700         S         (2)           700         S         (2)           701         S         (2)           702         S         (2)           732         S         (2)           901         S         (2)           901         S         (2)           901         S         (2)           917         S         (2)	Gammon Ln Gammon Rd Gammon Rd		1	by bldg 1	3
638         S         (           638         S         (         (         (         (         (         (         (         (         (         (         (         (         (         (         (         (         (         (         (         (         (         (         (         (         (         (         (         (         (         (         (         (         (         (         (         (         (         (         (         (         (         (         (         (         (         (         (         (         (         (         (         (         (         (         (         (         (         (         (         (         (         (         (         (         (         (         (         (         (         (         (         (         (         (         (         (         (         (         (         (         (         (         (         (         (         (         (         (         (         (         (         (         (         (         (         (         (         (         (         (         ( <td>Gammon Rd Gammon Rd</td> <td>·</td> <td>1</td> <td><u>_</u></td> <td>3</td>	Gammon Rd Gammon Rd	·	1	<u>_</u>	3
638         S         (           638         S         (           638         S         (           638         S         (           700         S         (           700         S         (           728         S         (           732         S         (           732         S         (           901         S         (           901         S         (           901         S         (           917         S         (	Gammon Rd	<u></u>	1		3
B38         S         C           638         S         C           700         S         C           720         S         C           728         S         C           732         S         C           901         S         C           901         S         C           917         S         C		Watts Rd	3	animal clinic	3
638         S         C           700         S         C           700         S         C           702         S         C           732         S         C           734         S         C           901         S         C           901         S         C           901         S         C           917         S         C			7		3
700         S         C           700         S         C           728         S         C           732         S         C           734         S         C           802         S         C           901         S         C           917         S         C	Gammon Rd		1	across from Seybold Rd	3
700         S         C           728         S         C           732         S         C           734         S         C           802         S         C           901         S         C           901         S         C           901         S         C           917         S         C	Gammon Rd Gammon Rd	<u> </u>	2	under beltline bridge	3
728     S     ()       732     S     ()       734     S     ()       802     S     ()       901     S     ()       901     S     ()       901     S     ()       917     S     ()	Gammon Rd	Watts Rd	5	2 butterfly	3
732         S         C           734         S         C           802         S         C           901         S         C           901         S         C           917         S         C	Gammon Rd	Vialio Nu	1 1		3
734         S         C           802         S         C           901         S         C           901         S         C           917         S         C	Gammon Rd		1	· · · · · · · · · · · · · · · · · · ·	3
802         S         0           901         S         0           901         S         0           917         S         0	Gammon Rd		13	Country Meadows Apt	3
901         S         0           901         S         0           917         S         0	Gammon Rd		3	Wood Hill Condos	3
917 S ( 917 S ( 917 S ( 917 S ( 917 S ( 917 S (	Gammon Rd		1		3
917 S ( 917 S ( 917 S ( 917 S ( 917 S (	Gammon Rd	Schroader Rd	1		3
917 S C 917 S C 917 S C	Gammon Rd	Park Ridge Dr	4	across from 6805 Park Ridge Dr	3
917 S ( 917 S (	Gammon Rd	Park Ridge Dr	4	by bldg 6814	3
917 S C	Gammon Rd	Park Ridge Dr	2	by bldg 6824	3
	Gammon Rd	Park Ridge Dr	1	by bldg 6830	3
917 S (	Gammon Rd	Park Ridge Dr	2	by bldg 6834	3
	Gammon Rd	Park Ridge Dr	· 2	by bidg 6814-36	3
	Gammon Rd	Park Ridge Dr	2	by bidg 6960-6974	3
	High Point Rd	800 block east side	6	east side between New Washburn and Watts	3
	High Point Rd	900 block east side	11	east side between Welton and New Washburn	3
	High Point Rd	1200 block east side	4 7	east side between Starr Grass and Velvet Leaf	3
	High Point Rd Jasmine Dr	1400 DIOCK East side	1 1	least side between TwinFlower and Start Grass	3
	Jasmine Dr	<u> </u>	1 1		
	Jasmine Dr		2		3
	Jasmine Dr		1 1	1	3
	Jasmine Dr	h	1 1		3
	Kottke Dr	Watts Rd	4	manor condos, by bldg 7037	3
	Kottke Dr	Watts Rd	4	by bldg 7091	3
701 ł	Kottke Dr		4	by bldg 7099	3
	Kottke Dr		2	by bidg 7079	3
	Kottke Dr		2	by bldg 779	3
	Kottke Dr		4	by bldg sign 801-887, 1 butterfly	3
	Kottke Dr	L	1	by storm oulet across from park	3
	La Pointe Ter	New Washburn Way	1		3
	Lindfield Rd		5		3
	Madeline Island	New Washburn Way	1	· · · · · · · · · · · · · · · · · · ·	
·	Mckenna Blvd	Morraine View Dr	1	<u>}</u>	3
	Mckenna Blvd Mckenna Blvd	Morraine View Dr	1	+	3
	Mckenna Bivd	<u> </u>	1	+	3
	Mckenna Blvd		1	1 butterfly	3
	Mckenna Blvd		1 1		3
	Mckenna Blvd		1	1 butterfly	3
	Mckenna Blvd		1		3
	Mckenna Blvd		4		3
	Mckenna Blvd		3 .	1 butterfly	3
		Pilgrim Rd	2		3
	Mckenna Blvd		4	Greenway	3
	Mckenna Blvd Mckenna Blvd	Pilgrim Rd	1		3
146 N	Mckenna Blvd		2		. 3

	Address	Frontage	# of	Comments	Area
		Frontage	Sawcuts	Comments	(see map
1153	Meadow Sweet Dr		1		3
1202	Meadow Sweet Dr		3		3
1205	Meadow Sweet Dr		1		3
1206	Meadow Sweet Dr		1		3
1209	Meadow Sweet Dr		1		3
1229	Meadow Sweet Dr	<u></u>			3
1242	Meadow Sweet Dr		1		3
1246	Meadow Sweet Dr		1		3
1250 1253	Meadow Sweet Dr Meadow Sweet Dr		1		3
1253	Meadow Sweet Dr		2		3
1257	Meadow Sweet Dr	······································	1		3
1261	Meadow Sweet Dr		1		
1281	Meadow Sweet Dr	· · · · · · · · · · · · · · · · · · ·	2		3
1281	Meadow Sweet Dr	Dayflower Dr	1		3
1001	Morraine View Dr		7	2 butterfly	3
1009	Morraine View Dr		3		3
1017	Morraine View Dr		4		3
1025	Morraine View Dr		1		3
1025	Morraine View Dr		1	······································	3
11020	Morraine View Dr		1	1 butterfly	3
1124	Morraine View Dr		1	by bldg 1148	3
1124	Morraine View Dr		6	by bldg 1140, 1 butterfly	3
1135	Morraine View Dr		6		3
2101	Muir Field Rd		3		3
2105	Muir Field Rd		2		3
2111	Muir Field Rd		1		3
2123	Muir Field Rd		1		3
2129	Muir Field Rd		1		3
2135	Muir Field Rd		1		3
2141	Muir Field Rd		2	· · · · · · · · · · · · · · · · · · ·	3
2309	Muir Field Rd		2		3
2313	Muir Field Rd	Lindfield Rd	4		3
6	New Berm Ct	Gammon Ln	2		3
10	New Berm Ct	Gammon Ln	1		3
7002	New Washburn Way		2		3
7010	New Washburn Way		2		3
7018	New Washburn Way		3		3
7025	New Washburn Way	Morraine View Dr	5	1 butterfly	3
7025	New Washburn Way		2		3
7026	New Washburn Way		4	1 butterfly	3
7033	New Washburn Way		2	2 butterfly	3
7034	New Washburn Way		4	1 butterfly	3
7101	New Washburn Way		3	······································	3
7102	New Washburn Way		3	1 butterfly	3
7118	New Washburn Way		2		3
7125	New Washburn Way		3	1 butterfly	3
7126	New Washburn Way		3	1 butterfly	3
7133	New Washburn Way		1	1 butterfly	3
7134	New Washburn Way	<u> </u>	1		3
7201	New Washburn Way		1		3
7202	New Washburn Way	+	1	· · · · · · · · · · · · · · · · · · ·	3
7209	New Washburn Way		1	4 b	3
7210	New Washburn Way		2	1 butterfly	3
7218	New Washburn Way		4	2 butterfly	3
7226	New Washburn Way	1	1		3
7302	New Washburn Way		2		3
7310	New Washburn Way	+	2	1 at West Valhalla Way	3
7317	New Washburn Way		3		3
7342	New Washburn Way	+	3	noth botwoon 7400/7359	3
7366	New Washburn Way	+	14	path between 7402/7358	3
7402	New Washburn Way	+		· · · · · · · · · · · · · · · · · · ·	3
7410	New Washburn Way	+			3
7430	New Washburn Way New Washburn Way	1	1	1 buttorfly	3
7438			1	1 butterfly	3
7441	New Washburn Way	+	1		3
7502	New Washburn Way	+			3
7509	New Washburn Way	+	1		3
7510	New Washburn Way	+	1		3
7602	New Washburn Way	+	2		3
7605	New Washburn Way	+	6		3
7701	New Washburn Way	+	. 4		3
1	Newberry Cir	+	1		3
2	Newberry Cir	1	1 3	1	

1997) 1997)

5

9.

DISTRICT 1 SAWCUTS - CONTRACT #8369								
	Address	Frontage	Sawcuts	Comments	(see ma			
2 601	Ondossagon Ct Ondossagon Way	S. High Point Rd	3		3			
602	Ondossagon Way		1	1 butterfly	3			
610	Ondossagon Way		1	· Julienty	3			
613	Ondossagon Way		1		3			
614	Ondossagon Way		1		3			
618	Ondossagon Way		1	· · · ·	3			
621	Ondossagon Way		1		3			
626	Ondossagon Way		3		3			
629	Ondossagon Way		4	1 butterfly	3			
701	Ondossagon Way		2	1 butterfly	3			
702	Ondossagon Way		1		3			
705	Ondossagon Way		1		3			
710	Ondossagon Way		1		3			
713	Ondossagon Way		3	· · · · · · · · · · · · · · · · · · ·	3			
714	Ondossagon Way		2	· · · · · · · · · · · · · · · · · · ·	3			
718 722	Ondossagon Way Ondossagon Way		3		3			
801	Ondossagon Way		. 7	1 butterfly	3			
802	Ondossagon Way		2	<u> </u>	3			
805	Ondossagon Way		2		3			
806	Ondossagon Way		2		3			
810	Ondossagon Way	· · · · · · · · · · · · · · · · · · ·	1		3			
813	Ondossagon Way		3	1 butterfly	3			
814	Ondossagon Way		1		3			
821	Ondossagon Way	New Washburn Way	3	2 butterfly	3			
821	Ondossagon Way		5		3			
822	Ondossagon Way		1		3			
826	Ondossagon Way	New Washburn Way	5	2 butterfly	3			
826	Ondossagon Way		4		3			
029	Pagham Dr	Main Finish Dat	2		3			
7030 702	Pagham Dr	Muir Field Rd	5	· · · · · · · · · · · · · · · · · · ·	3			
802	Park Edge Dr Park Edge Dr		1		3			
811	Park Edge Dr		1		3			
814	Park Edge Dr	+	1	······································	3			
821	Park Edge Dr	Edgartown Ct	1		3			
5906	Park Edge Dr		1		3			
925	Park Edge Dr		5	1 butterfly	3			
925	Park Edge Dr	Gammon Ln	2		3			
805	Park Ridge Dr		1		3			
813	Park Ridge Dr		1	·	3			
921	Park Ridge Dr		2		3			
814	Pilgrim Rd		2		3			
922	Pilgrim Rd		1	· · · · · · · · · · · · · · · · · · ·	3			
926	Pilgrim Rd		1		3			
930	Pilgrim Rd		1					
701 701	Raymond Rd Raymond Rd	McKenna Blvd	1		3			
5702	Raymond Rd	McKenna Blvd	1		3			
702	Raymond Rd	McKenna Bivd	5	at comer	3			
702	Raymond Rd		2		3			
5706	Raymond Rd		2		3			
706	Raymond Rd		1	by 6718	3			
5709	Raymond Rd		4		3			
5726	Raymond Rd		1		3			
5746	Raymond Rd		1		3			
746	Raymond Rd	Bennett Ct	1		3			
753	Raymond Rd	<u> </u>	5	by bldg 6749	3			
801	Raymond Rd	Canterbury Rd	1.	by bldg 6947	3			
801	Raymond Rd	<u> </u>	1	by bldg 6901	3			
801	Raymond Rd	· · · · ·	1	by bldg 6833-6847	3			
801 802	Raymond Rd Raymond Rd	+	2	by bidg 6817-6831 by 6758-6754	3			
802	Raymond Rd Raymond Rd		1	by 6806-6802	3			
002	Raymond Rd		2	Cocoa Beach	3			
001	Raymond Rd	Canterbury Rd	4	Boca Grande Way	3			
001	Raymond Rd	Canterbury Rd	3	Daytona Beach Dr	3			
002	Raymond Rd		1	by bldg 36	3			
099	Raymond Rd		5		3			
2	Schoenemann Ct	McKenna Blvd	2		3			
949	Schroader Rd		. 1		3			
1	Singleton Ct		2	by bldg 13-15	3			

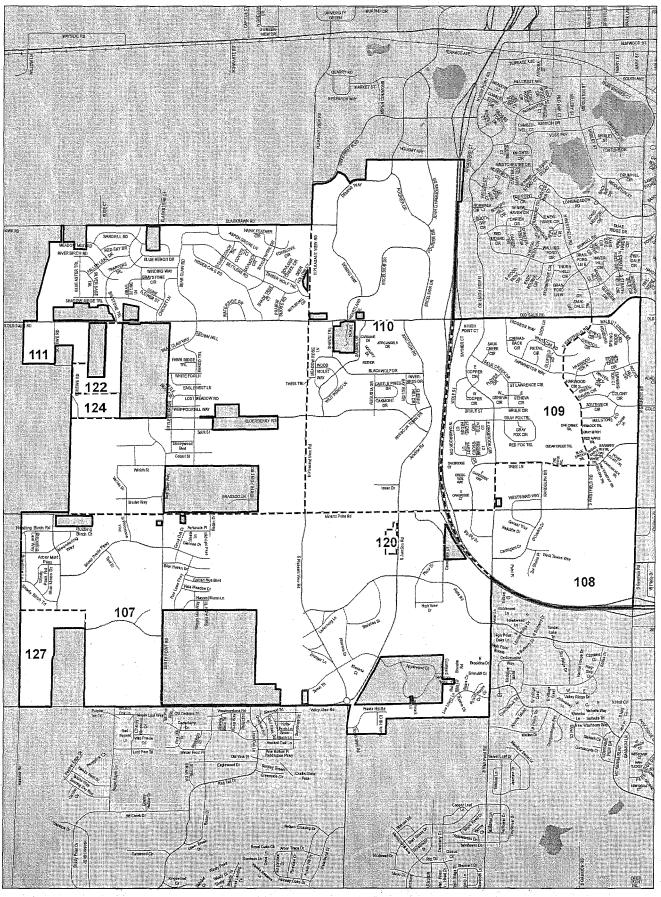
	Address	Frontage	# of	Comments	Area
			Sawcuts 1		(see map
2	Singleton Ct Singleton Ct		1	by bldg 10-12	3
1	Siskiwt Cir	Morraine View Dr	4	2 butterfly	3
701	Sky Ridge Dr		2	Watts comer	3
702	Sky Ridge Dr		1		3
703	Sky Ridge Dr		1		3
706	Sky Ridge Dr	Watts Rd	2	backside on Watts	3
710	Sky Ridge Dr	Watts Rd	1	backside on Watts	3
754	Sky Ridge Dr	·	1		3
777	Sky Ridge Dr	Watts Rd	1	1 butterfly	3
777	Sky Ridge Dr		1		3
782	Sky Ridge Dr		1	· · · · · · · · · · · · · · · · · · ·	3
793	Sky Ridge Dr		1		3
813	Sky Ridge Dr		1		3
818	Sky Ridge Dr		3	1 buttorfu	3
819	Sky Ridge Dr		3	1 butterfly	3
840 843	Sky Ridge Dr Sky Ridge Dr		1		3
846	Sky Ridge Dr		1		3
869	Sky Ridge Dr		1		3
870	Sky Ridge Dr		3		3
901	Sky Ridge Dr		1		3
925	Sky Ridge Dr		3	· · · · · · · · · · · · · · · · · · ·	3
926	Sky Ridge Dr		3		3
302	Starr Grass Dr		2		3
305	Starr Grass Dr		1		3
309	Starr Grass Dr		1		3
310	Starr Grass Dr		1		3
314	Starr Grass Dr		1		3
1314	Starr Grass Dr	Dayflower Dr	1		3
1413	Starr Grass Dr		2	1 butterfly	3
1417	Starr Grass Dr		1		3
422	Starr Grass Dr		1		3
425	Starr Grass Dr		1		3
1426	Starr Grass Dr		3		3
1429	Starr Grass Dr		2	1 butterfly	3
1430	Starr Grass Dr		2		3
1434	Starr Grass Dr		1		3
1438	Starr Grass Dr	· · · · · · · · · · · · · · · · · · ·	3		3
1446 6702	Starr Grass Dr Tottenham Rd	McKenna Blvd	2		3
5702	Tottenham Rd		1		3
6718	Tottenham Rd	Wickham Ct	7	1 butterfly	3
5718	Tottenham Rd	THORNAL OC	4	by bldg 6720-6718	3
5718	Tottenham Rd	······································	3	by bldg 6728-6726	3
6718	Tottenham Rd		2	by bldg 6732-6730, 1 butterfly	3
6754	Tottenham Rd		3	by bldg 6734-6748, 1 butterfly	3
6754	Tottenham Rd		1	1 butterfly	3
6754	Tottenham Rd		1	by bldg 6818-6832	3
5901	Tottenham Rd	Canterbury Rd	3	by bldg 2113	3
6901	Tottenham Rd	Canterbury Rd	2	by bldg 2103	3
6901	Tottenham Rd		1	by bldg 6717	3
5901	Tottenham Rd		1	by bldg 6901	3
5950	Tottenham Rd	Canterbury Rd	1	by bldg 2009	3
6950	Tottenham Rd		2	by bldg 6924	3
7605	Twinflower Dr		1		3
7606	Twinflower Dr		1		3
7609	Twinflower Dr		1		3
7705	Twinflower Dr		1	· · · · · · · · · · · · · · · · · · ·	3
7706	Twinflower Dr		1		3
7710	Twinflower Dr		2		3
7713 7714	Twinflower Dr Twinflower Dr		<u>2</u>		3
1202	Twinleaf Ln		2	······································	3
1202	Twinleaf Ln	Dayflower Dr	1		3
1202	Twinleaf Ln		1		3
1210	Twinleaf Ln		1		3
1218	Twinleaf Ln		1		3
1226	Twinleaf Ln		1	1	3
1229	Twinleaf Ln		2		3
1234	Twinleaf Ln		1		3
1237	Twinleaf Ln		1		3
1278	Twinleaf Ln		2		3
	E Valley Ridge Dr	Kottke Dr	1		3

· · · · · · ·	DISTRICT 1	SAWCUTS	- CONTRACT #8369	
Address	Frontage	# of	Comments	Area
E Valley Ridge I	r j	Sawcuts 2		(see map) 3
E Valley Ridge I		2		3
W Valley Ridge I		1	backside of 7222 near light pole	3
W Valley Ridge I		1	backside of 7222 near hydrant	. 3
W Valley Ridge I		1	backside of 7222 near plant bed	3
E Valley Ridge I W Valley Ridge I		2	backside of 7248 between red fence and tree	3
W Valley Ridge I		2		- 3
W Valley Ridge I		1		3
W Valley Ridge I	r i	3		3
W Valley Ridge [		1	backside of 7449 next to path	3
W Valley Ridge I		1		3
W Valley Ridge		1 1		3
W Valley Ridge I W Valley Ridge I		1	· · · · · · · · · · · · · · · · · · ·	3
Velvet Leaf Dr		2		3
Velvet Leaf Dr		2		3
Velvet Leaf D		2	1 butterfly	3
Velvet Leaf Dr		2	1 butterfly	3
Velvet Leaf Dr	· · · · · · · · · · · · · · · · · · ·	2		3
Velvet Leaf D		1	<u></u>	3
Velvet Leaf Dr Velvet Leaf Dr	Dayflower Dr	12		3
Velvet Leaf Dr		- 2 3	<u></u>	3
Velvet Leaf Dr		2		3
Velvet Leaf Dr		1		3
Velvet Leaf Dr		1		3
Velvet Leaf Dr		1		3
Velvet Leaf Dr		1		3
Watts Rd	Katting Di	9	oid Sams Club, 1 butterfly	3
Watts Rd	Kottke Dr Kottke Dr	2	backside of apt bldg	3
Watts Rd Watts Rd		1	by Kottke & Valley Ridge	3
Watts Rd	Kottke Dr		by bidg 806	3
Watts Rd	Kottke Dr	1	north of bldg 806	3
Watts Rd		3	by stop lights across from Walmart	3
Watts Rd		1	next to 701-926 sign	3
Watts Rd		2	Blueberry Hills Apt	3
Watts Rd		1		3
Watts Rd		6	Walmart	3
Watts Rd Watts Rd	Kottke Dr	6	Timberlake Village	3
Watts Rd		3	High Point park	3
Watts Rd		1	Lincoln Ridge Apt	3
Watts Rd		2	by N Lincoln Ridge Dr	3
Watts Rd		1	Lincoln Ridge Apt bldg 2	3
Watts Rd		5	High Point Woods	3
Watts Rd		4	S High Point corner	.3
Watts Rd	S. High Point Rd	3	·	3
Watts Rd	S. High Point Rd	6	south side of watts	3
Watts Rd Watts Rd	S. High Point Rd	3	bldg 9	3
Watts Rd	S. High Point Rd	4	at corner	3
Watts Rd	Watts Rd	1	bidg 17	3
Welton Dr	New Washburn Way	11		3
Welton Dr		5		3
Welton Dr	New Washburn Way	2	1 butterfly	3
Welton Dr	·	2		3
Welton Dr		2	<u> </u>	3
Welton Dr		1		3
Welton Dr Welton Dr		2		3
Welton Dr	····	2	1 butterfly	3
Welton Dr		1		3
Welton Dr		1	1 butterfly	3
Welton Dr		2		3
Welton Dr		4	1 butterfly	3
Welton Dr		1		3
Welton Dr		2	1 butterfly	3
Welton Dr	·	2	1 butterfly	3
Welton Dr		2		3
Welton Dr		1		3
Welton Dr Welton Dr		4	1 butterfly	3
			i battorij	

Address	Frontage	# of Sawcuts	Comments	Area (see map)
7626 Welton Dr		1		3
7710 Welton Dr		2		3
7717 Welton Dr		6		3
7718 Welton Dr	S. High Point Rd	7	3 butterfly	3
7718 Welton Dr	-	5		3
2318 Whitlock Rd		1		3
2330 Whitlock Rd	Lindfield Rd	2		3
1 N Wickham Ct	Tottenham Rd	3	1 butterfly	3
1 S Wickham Ct	Tottenham Rd	9		3
2 S Wickham Ct	Tottenham Rd	1		3
9 N Wickham Ct		6	by bldg 9, 1 butterfly	3
9 S Wickham Ct		1		3
10 N Wickham Ct		1	by bldg 6-10	3
6814 Winstone Dr		1		3
	TOTAL # OF SAWCUTS:	1677		

# **City of Madison Aldermanic District 9 and Wards**

Effective January 1, 2012 Prepared by City of Madison Planning Division on 4/5/2016 Aldermanic District



		1	# of		Area
-	Address	Frontage	Sawcuts	Comments	(see map
701	Bear Claw Way		1	Church at Old Sauk corner	1
805	Bear Claw Way		1		1
901	Bear Claw Way		2		1
9245	Bear Claw Way		1		
9233	Bear Claw Way		1		1
9229	Bear Claw Way Bear Claw Way		1		1
9206 9210	Bear Claw Way Bear Claw Way				1
9226	Bear Claw Way			· · · · · · · · · · · · · · · · · · ·	
9238	Bear Claw Way		1		1
9246	Bear Claw Way		1		1
9258	Bear Claw Way		1		1
906	Bear Claw Way		2		1
902	Bear Claw Way		1		. 1
9501	Blue Heron Dr	Bear Claw Way	1		1
702	Bear Claw Way		1	726 frontage	1
701	Cricket Ln		1		
737	Cricket Ln		1	741 frontage 749 frontage	1
737 737	Cricket Ln Cricket Ln		1	753 frontage	1
737	Cricket Ln	····	1	755 frontage	1
746	Cricket Ln		1		1
9630	Shadow Ridge Trl		1		1
9638	Shadow Ridge Trl	· · · · · · · · · · · · · · · · · · ·	1		1
9629	Shadow Ridge Tri		1		1
9617	Shadow Ridge Tri		1		1
9609	Shadow Ridge Trl		1		1
701	Cone Flower St		2		1
729	Cone Flower St		1		1
14	Greystone Cir		1		1
6	Greystone Cir Greystone Cir		1		1
738	Greystone Ln		1	······································	1
718	Greystone Ln		1	······································	1
710	Greystone Ln		1	· · · · · · · · · · · · · · · · · · ·	1
750	Cone Flower St	Greystone Ln	1		1
742	Cone Flower St		1		1
905	Winding Way		1		1
921	Winding Way		1	·	1
1001	Winding Way		1		1
1009	Winding Way		1		1
1013	Winding Way		1		
1017 9629	Winding Way Sandhill Rd		2		1
9501	Blue Heron Dr	Bear Claw Way	2	1	1
9534	Sandhill Rd	Boar olaw yay	1	www	
9534	Blue Heron Dr		2		1
9622	Sandhill Rd		1		1
1109	Winding Way		1	······································	1
1111	Winding Way		2		1
1102	Winding Way		4		1
9826	Sandhill Rd		1		1
9830	Sandhill Rd		4		1
9809	Sandhill Rd		1 2		1
9715 9709	Sandhill Rd Sandhill Rd		1		1
9709	Sandhill Rd		2		1
9702	Red Sky Dr	Winding Way	1		
9706	Red Sky Dr		1		1
9714	Red Sky Dr		1		1
9802	Red Sky Dr		1		1
1014	Meadow Mist Rd		1		1
1006	Meadow Mist Rd		1		1
1006	Winding Way		4		1
942	Winding Way		2		1
. 938	Winding Way		1		1
926	Winding Way		1		1
906	Winding Way		1		1
937 9710	Winding Way Trappers Trl		3		1
9710	Trappers Trl		1		1
			2		1
	Fallen Leat Dr				
9809 9710	Fallen Leaf Dr Fallen Leaf Dr		1		1

1.1	• • •		# of	- CONTRACT #8369	Area
	Address	Frontage	Sawcuts	Comments	(see map
1014	River Birch Rd		1		1
9905	Fallen Leaf Dr		1		1
902	River Birch Rd		1		1.
9701	Trappers Tri		1	· · · · · · · · · · · · · · · · · · ·	1
9701	Brader Way		1		1
9701	Brader Way	Mineral Point Rd	2		1
9401	Cobalt St		1	· · · · · · · · · · · · · · · · · · ·	1
225	Fargo Trl		1	· · · · · · · · · · · · · · · · · · ·	1
9329	Spirit St		1		. 1
329	Fargo Tri		1		1
415	Fargo Trl		1	· · · · · · · · · · · · · · · · · · ·	11
431	Fargo Tri		1	· · · · · · · · · · · · · · · · · · ·	
463	Fargo Trl		2		1
501 507	Fargo Tri		1		1
	Fargo Tri Fargo Tri		3		1
557 575	Fargo Trl	· · · · · · · · · · · · · · · · · · ·	1	Fargo and Bear Claw corner	1
				eastside Bear Claw between Old Sauk and Crown Hill	1
647 652	Bear Claw Way Bear Claw Way		1	pessare bear claw perween Olu Sauk and Clown Hill	1
646	Bear Claw Way		2	602 thru 616 frontage	1 1
574	Fargo Trl		2	578 frontage	1
574	Fargo Tri		1	564 frontage	1
<u> </u>	Fawn Ridge Cir	Fargo Trl	1		1
9427	White Fox Ln		1		1
9419	White Fox Ln		2		1
9409	White Fox Ln	-	1	· · · · · · · · · · · · · · · · · · ·	1
9418	Eagle Nest Ln		1	<u> </u>	1
9422	Eagle Nest Ln		1		1
9426	Eagle Nest Ln		1		1
9434	Eagle Nest Ln		1		1
9419	Eagle Nest Ln		2		1
9409	Eagle Nest Ln		2		1
9402	Lost Meadow Rd		1		1
9418	Lost Meadow Rd		1		1
9430	Lost Meadow Rd		1		1
9419	Lost Meadow Rd		1		1
9405	Lost Meadow Rd		1		1
9430	Whippoorwill Way		1		1
9431	Whippoorwill Way		1		1
9405	Whippoorwill Way		1		1
9401	Whippoorwill Way		1		1
9422	Elderberry Rd		1		1
9438	Elderberry Rd		1		1
9413	Elderberry Rd		1		1
9405	Elderberry Rd		11		1
9407	Stoneywood Blvd		11	· · · · · · · · · · · · · · · · · · ·	1
9443	Stoneywood Blvd	·	2	vacant lot, SE corner Stoneywood and Little Bear	1
430	Little Bear Dr		1		1
408	Little Bear Dr		2		1
413	Big Stone Trl		1	· · · · · · · · · · · · · · · · · · ·	1
9903	White Fox Ln		1		1
9829	Cape Silver Way		1		1
701	Prairie Smoke Rd		2	<u> </u>	1
709	Prairie Smoke Rd		1		1
713	Prairie Smoke Rd		2		1
721	Prairie Smoke Rd		1	·····	1
726	Prairie Smoke Rd		2		1
722	Prairie Smoke Rd	- <u> </u>	2	· · · · · · · · · · · · · · · · · · ·	1
718	Prairie Smoke Rd		2	<u> </u>	1
714	Prairie Smoke Rd		2		1
710	Prairie Smoke Rd		1		1
702	Prairie Smoke Rd		1		1
701	Hidden Cave Rd		2	· · · · · · · · · · · · · · · · · · ·	1
709	Hidden Cave Rd	Hidden Cours Dd	1		1
729	Swallowtail Dr	Hidden Cave Rd	5		· · · · · · · · · · · · · · · · · · ·
813	Hidden Cave Rd		1	· · · · · · · · · · · · · · · · · · ·	1
821	Hidden Cave Rd		1		
829	Hidden Cave Rd		2		1
833	Hidden Cave Rd				1
901	Hidden Cave Rd	Stadacoach Td	2		1
901 905	Hidden Cave Rd Hidden Cave Rd	Stagecoach Trl	2		1
909	Hidden Cave Rd		2	<u> </u>	1
			2		1
921	Hidden Cave Rd				1

	ـــــــــــــــــــــــــــــــــــــ	<b>-</b> .	# of	<b>A</b>	Area
	Address	Frontage	Sawcuts	Comments	(see map
938	Hidden Cave Rd		2		1
934	Hidden Cave Rd		1		1
926	Hidden Cave Rd		1		1
922	Hidden Cave Rd		1		1
834	Hidden Cave Rd		2		1
818	Hidden Cave Rd		1		1
814	Hidden Cave Rd		2		1
802	Hidden Cave Rd		5		1
730	Hidden Cave Rd		2		1
726	Hidden Cave Rd		4		1
722	Hidden Cave Rd		1		1
702	Hidden Cave Rd		2		1
9133	Settlers Rd		1		1
9129	Settlers Rd		2		1
9125	Settlers Rd		3		1
9113	Settlers Rd		2		1
9109	Settlers Rd		2		1
9101	Settlers Rd		3		1
9037	Settlers Rd		1		1
9037	Settlers Rd	Stagecoach Trl	1		1
9029	Settlers Rd		1		1
9029	Settlers Rd		1 1		1 1
740	Swallowtail Dr		1		1 1
736	Swallowtail Dr	-	3		1
736	Swallowtail Dr Swallowtail Dr		3		1
729 733	Swallowtail Dr Swallowtail Dr		5		1
				······································	
737	Swallowtail Dr		2		1
8921	Settlers Rd		2	······································	1
8809	Settlers Rd		2		1
8801	Settlers Rd		1		1
8802	Old Sauk Rd	Timber Wolf Trl	8	condos on NW comer of Old Sauk and Pleasant View	1
8802	Timber Wolf Tri		3		1
8814	Timber Wolf Tri		1		1
8818	Timber Wolf Trl		2		1
2	Deer Hollow Ct	Timber Wolf Tri	1		1
1	Boulder Creek Cir	Timber Wolf Trl	5		1
2	Boulder Creek Cir	Timber Wolf Trl	2		1
8917	Timber Wolf Trl		1		1
8905	Timber Wolf Trl		1	·····	1
8901	Timber Wolf Trl		1	· · · · · · · · · · · · · · · · · · ·	1
8821	Timber Wolf Trl		2		1
8802	Settlers Rd		2		1
8802	Settlers Rd	Timber Wolf Trl	2		1
8810	Settlers Rd		5		1
8914	Settlers Rd		4		1
8922	Settlers Rd		11		1
8922	Settlers Rd	Swallowtail Dr	2	·····	1
805	Swallowtail Dr		3		1
901	Swallowtail Dr		7	park frontage	1
1	Foxglove Cir	Swallowtail Dr	1		1
1101	Swallowtail Dr		1		1
1113	Swallowtail Dr		1		1
1117	Swallowtail Dr		1		1
1121	Swallowtail Dr		2		1
1114	Swallowtail Dr		1		1
2	Hawk Feather Cir	Swallowtail Dr	4		1
1006	Swallowtail Dr		2	greenway frontage between Hawk Feather/Aspen Grove	1
902	Swallowtail Dr		2		1
806	Swallowtail Dr		1		1
9002	Settlers Rd		4		1 1
9002	Settlers Rd	Swailowtail Dr	7		1 1
9010	Settlers Rd		1 1		1
9022	Settlers Rd		3		1
9022	Settlers Rd		1		1
9020	Settiers Rd		1		1
	Settiers Rd		1		
9106			1		1
9118	Settlers Rd				1
9122	Settlers Rd		1		1
9126	Settlers Rd				1
9130	Settlers Rd		1		1
9134	Settlers Rd		2		1
9138	Settlers Rd		2		11
9202	Settlers Rd		3		1
	Stagecoach Tri		2		1

8801         Blackhawk Rd         1         9110           9122         Waterside St         2         9118 frontage           9122         Waterside St         2         9118 frontage           9122         Waterside St         3         9122 frontage           9240         Waterside St         1         9201           9201         Waterside St         2         9121 frontage           9201         Waterside St         2         9121 frontage           9201         Waterside St         1         9117/1919 fro           1240         Derning Way         1         1           1212         Derning Way         13         8701         Blackhawk Rd         1         SW comer of           1002         Derning Way         1         greenway fror         7         7           700         Heartland Trl         2         1         9         1           701         Heartland Trl         1         1         1         1           701         Heartland Trl         2         1         1         1           701         Derning Way         2         1         1         1         1         1	Comments         Area (see map)           1         1           1         1           1         1           1         1           1         1           1         1           1         1           1         1           1         1           1         1           1         1           1         1           1         1           1         1           1         1           1         1           1         1           1         1           1         1           1         1           1         1           1         1           1         1           1         1           1         1           1         1           1         1           1         1           1         1           1         1           1         1           1         1           1         1           1         1           1
Sawcuts         Sawcuts           805         Stagecoach Tri         1           817         Stagecoach Tri         2           817         Stagecoach Tri         2           817         Stagecoach Tri         4           817         Stagecoach Tri         4           817         Stagecoach Tri         4           818         Stagecoach Tri         4           816         Stagecoach Tri         Aspen Grove Ln         2           1         Coyota Ct         Aspen Grove Ln         2           910         Swallowtail Dr         Aspen Grove Ln         2           9101         Swallowtail Dr         Aspen Grove Ln         2           9022         Aspen Grove Ln         2         9           9034         Aspen Grove Ln         2         9           9042         Aspen Grove Ln         1         9           9034         Aspen Grove Ln         2         9           9042         Aspen Grove Ln         3         1           9044         Aspen Grove Ln         3         1           9044         Aspen Grove Ln         3         1           9144         Aspen Grove Ln	(see map)
809         Stagecoach Tri         1           817         Stagecoach Tri         2           817         Stagecoach Tri         2           817         Stagecoach Tri         2           812         Stagecoach Tri         4           812         Stagecoach Tri         2           816         Stagecoach Tri         2           816         Stagecoach Tri         2           1         Coyols Ct         Aspen Grove Ln         2           1         Coyols Ct         Aspen Grove Ln         2           910         Swallowtail Dr         Aspen Grove Ln         2           911         Aspen Grove Ln         3	1           1           1           1           1           1           1           1           1           1           1           1           1           1           1           1           1           1           1           1           1           1           1           1           1           1           1           1           1           1           1           1           1           1           1           1           1           1           1           1           1           1           1           1           1           1           1           1           1           1           1           1           1           1
813         Stagecoach Tri         2           817         Stagecoach Tri         1           817         Stagecoach Tri         4           818         Stagecoach Tri         4           819         Stagecoach Tri         4           9125         Aspen Grove Ln         2           816         Stagecoach Tri         Aspen Grove Ln         2           1         Coyote Ct         Aspen Grove Ln         2           910         Swallowtall Dr         1         1           910         Swallowtall Dr         Aspen Grove Ln         2           9014         Aspen Grove Ln         3         1           9023         Aspen Grove Ln         2         1           9024         Aspen Grove Ln         1         1           9032         Aspen Grove Ln         1         1           9044         Aspen Grove Ln         1         1           9045         Aspen Grove Ln         3         4           9046         Aspen Grove Ln         3         1           9047         Aspen Grove Ln         3         1           9048         Aspen Grove Ln         3         1           9049<	1           1           1           1           1           1           1           1           1           1           1           1           1           1           1           1           1           1           1           1           1           1           1           1           1           1           1           1           1           1           1           1           1           1           1           1           1           1           1           1           1           1           1           1           1           1           1           1           1           1           1           1           1           1
817       Stagecoach Tri       Aspen Grove Ln       2         817       Stagecoach Tri       4       4         9125       Aspen Grove Ln       2       2         816       Stagecoach Tri       2       2         816       Stagecoach Tri       Aspen Grove Ln       1       2         1       Coyote Ct       Aspen Grove Ln       1       2         1       Coyote Ct       Aspen Grove Ln       2       2         910       Swallowtail Dr       Aspen Grove Ln       3       3         9102       Aspen Grove Ln       2       2       2         9024       Aspen Grove Ln       1       1       1         9025       Aspen Grove Ln       1       2       2         9026       Aspen Grove Ln       1       1       2         9026       Aspen Grove Ln       1       1       2         9026       Aspen Grove Ln       1       2       2         9028       Aspen Grove Ln       1       1       2         9024       Aspen Grove Ln       3       1       8         9124       Aspen Grove Ln       3       1         9124	1           1           1           1           1           1           1           1           1           1           1           1           1           1           1           1           1           1           1           1           1           1           1           1           1           1           1           1           1           1           1           1           1           1           1           1           1           1           1           1           1           1           1           1           1           1           1           1           1           1           1           1           1           1
802         Stagecoach Tri         4           9125         Aspen Grove Ln         2           816         Stagecoach Tri         Aspen Grove Ln         2           816         Stagecoach Tri         Aspen Grove Ln         1           2         Monarch Cir         Aspen Grove Ln         1           910         Swallowfail Dr         1         1           910         Swallowfail Dr         3         1           910         Swallowfail Dr         3         1           910         Swallowfail Dr         3         1           9104         Aspen Grove Ln         3         1           9022         Aspen Grove Ln         2         1           9024         Aspen Grove Ln         1         1           9044         Aspen Grove Ln         2         1           9042         Aspen Grove Ln         3         1           9124         Aspen Grove Ln         3         1           9124         Aspen Grove Ln         3         1           9122         Waterside St         2         9110 frontage           9122         Waterside St         3         9122 frontage           9122	1         1         1         1         1         1         1         1         1         1         1         1         1         1         1         1         1         1         1         1         1         1         1         1         1         1         1         1         1         1         1         1         1         1         1         1         1         1         1         1         1         1         1         1         1         1         1         1         1         1         1         1         1         1         1         1 <td< td=""></td<>
9125         Aspen Grove Ln         2           816         Stagecoach Tri         Aspen Grove Ln         2           1         Coyots Ct         Aspen Grove Ln         2           1         Coyots Ct         Aspen Grove Ln         2           1         Coyots Ct         Aspen Grove Ln         2           910         Swallowtail Dr         Aspen Grove Ln         3           9014         Aspen Grove Ln         3         3           9022         Aspen Grove Ln         1         2           9038         Aspen Grove Ln         1         2           9044         Aspen Grove Ln         1         2           9045         Aspen Grove Ln         1         2           9046         Aspen Grove Ln         2         2           9047         Aspen Grove Ln         2         2           9018         Biackhawk Rd         1         across from 9           9012         Waterside St         2         9116 frontage           9122         Waterside St         3         9122 frontage           9210         Waterside St         3         92142 frontage           9211         Waterside St         1         9117	1 1 1 1 1 1 1 1 1 1 1 1 1 1 1 1 1 1 1
816         Stagecoach Tri         Aspen Grove Ln         2           816         Stagecoach Tri         Aspen Grove Ln         1           2         Monarch Cir         Aspen Grove Ln         1           2         Monarch Cir         Aspen Grove Ln         2           910         Swallowtall Dr         Aspen Grove Ln         2           9214         Aspen Grove Ln         3         1           9223         Aspen Grove Ln         2         1           9224         Aspen Grove Ln         1         1           9236         Aspen Grove Ln         1         1           9244         Aspen Grove Ln         2         1           9244         Aspen Grove Ln         3         across from 9           9301         Blackhawk Rd         1         1           9224         Mapen Grove Ln         3         3           9301         Blackhawk Rd         1         1           9424         Aspen Grove Ln         3         3           9421         Aspen Grove Ln         3         2           9424         Aspen Grove Ln         3         3           9425         Materide St         1         9	1           1           1           1           1           1           1           1           1           1           1           1           1           1           1           1           1           1           1           1           1           1           1           1           1           1           1           1           1           1           1           1           1           1           1           1           1           1           1           1           1           1           1           1           1           1           1           1           1           1           1           1           1           1
816         Stagecoach Trl         Aspen Grove Ln         1           1         Coyote Ct         Aspen Grove Ln         1           2         Monarch Cir         Aspen Grove Ln         2           910         Swallowtail Dr         Aspen Grove Ln         2           910         Swallowtail Dr         Aspen Grove Ln         3           9018         Aspen Grove Ln         3         1           9022         Aspen Grove Ln         1         1           9038         Aspen Grove Ln         1         1           9044         Aspen Grove Ln         1         1           9045         Aspen Grove Ln         1         1           9046         Aspen Grove Ln         3         3           9147         Aspen Grove Ln         3         3           9148         Hawk Feather Cir         Blackhawk Rd         1         9101 frontage           9122         Waterside St         2         9113 frontage         9242 frontage           9201         Waterside St         3         9122 frontage         9201 frontage           9201         Waterside St         1         9117/9119 fro         9243 frontage           9201         Waterside	1 1 1 1 1 1 1 1 1 1 1 1 1 1 1 1 1 1 1
1         Coyote Ct         Aspen Grove Ln         1           2         Monarch Cir         Aspen Grove Ln         2           910         Swallowtail Dr         Aspen Grove Ln         3           9214         Aspen Grove Ln         3         3           9222         Aspen Grove Ln         3         3           9222         Aspen Grove Ln         1         3           9224         Aspen Grove Ln         1         3           9225         Aspen Grove Ln         1         1           9246         Aspen Grove Ln         1         1           9247         Aspen Grove Ln         3         across from 9           9261         Blackhawk Rd         1         across from 9           93601         Blackhawk Rd         1         1           9222         Waterside St         1         9110 frontage           9221         Waterside St         2         9113 frontage           9201         Waterside St         1         9121 frontage           9201         Waterside St         1         9117/9119 fro           1240         Derning Way         1         1           1211         Derning Way         1 </td <td>1 1 1 1 1 1 1 1 1 1 1 1 1 1 1 1 1 1 1</td>	1 1 1 1 1 1 1 1 1 1 1 1 1 1 1 1 1 1 1
2         Monarch Cir         Aspen Grove Ln         2           910         Swallowtail Dr         Aspen Grove Ln         3           911         Aspen Grove Ln         3         3           912         Aspen Grove Ln         3         3           912         Aspen Grove Ln         3         3           912         Aspen Grove Ln         1         2           926         Aspen Grove Ln         1         3           927         Aspen Grove Ln         1         3           928         Aspen Grove Ln         1         3           924         Aspen Grove Ln         3         3           924         Aspen Grove Ln         3         3         3           924         Aspen Grove Ln         3         4         4kw Feather Cir         Blackhawk Rd         1         9           9212         Waterside St         2         9         9         10         frontage           9212         Waterside St         3         9         12         frontage           9210         Waterside St         1         9         17         10           1212         Deming Way         1         1	1 1 1 1 1 1 1 1 1 1 1 1 1 1 1 1 1 1 1
910         Swallowtail Dr         Aspen Grove Ln         2           9014         Aspen Grove Ln         3	1 1 1 1 1 1 1 1 1 1 1 1 1 1 1 1 1 1 1
2014         Aspen Grove Ln         3           2018         Aspen Grove Ln         3           2022         Aspen Grove Ln         2           2038         Aspen Grove Ln         1           2044         Aspen Grove Ln         1           2045         Aspen Grove Ln         1           2046         Aspen Grove Ln         1           2047         Aspen Grove Ln         3           43         Hawk Feather Cir         Blackhawk Rd         1           2016         Askchawk Rd         1         across from 9           2022         Waterside St         3         9122 frontage           2020         Waterside St         3         922 frontage           2020         Waterside St         2         9121 frontage           2020         Waterside St         1         917/9119 fro           2020         Waterside St         1         917/9119 fro           2030         Waterside St         1         917/9119 fro           204         Waterside St         1         917/9119 fro           2031         Waterside St         1         917/9119 fro           2031         Derning Way         1         1 <td>1 1 1 1 1 1 1 1 1 1 1 1 1 1</td>	1 1 1 1 1 1 1 1 1 1 1 1 1 1
2018         Aspen Grove Ln         3           2022         Aspen Grove Ln         1           2028         Aspen Grove Ln         1           2038         Aspen Grove Ln         2           2040         Aspen Grove Ln         1           2041         Aspen Grove Ln         2           2042         Aspen Grove Ln         2           2124         Aspen Grove Ln         2           43         Hawk Feather Cir         Blackhawk Rd         1           2122         Waterside St         2         9118 frontage           2122         Waterside St         3         9122 frontage           2001         Waterside St         1         9110 frontage           2001         Waterside St         2         912 frontage           2001         Waterside St         1         9117/9119 fro           2121         Derning Way         1         1           2011         Waterside St         1         9117/9119 fro           2121         Derning Way         1         1           20201         Waterside St         1         9117/9119 fro           2121         Derning Way         1         1	1 1 1 1 1 1 1 1 1 1 1 1 1 1
222         Aspen Grove Ln         1           2026         Aspen Grove Ln         1           2034         Aspen Grove Ln         2           2036         Aspen Grove Ln         1           2042         Aspen Grove Ln         1           2043         Aspen Grove Ln         3           2044         Aspen Grove Ln         3           2124         Aspen Grove Ln         3           2124         Aspen Grove Ln         3           2125         Waterside St         2           2122         Waterside St         2           2122         Waterside St         3           2122         Waterside St         2           2122         Waterside St         2           2120         Waterside St         2           2121         Derning Way         1           2120         Pening Way         1           2121         Derning Way         1           2131         Blackhawk Rd         1         SW corner of           2141         Derning Way         1         1           2120         Derning Way         1         1           2121         Derning Way         1 </td <td>1 1 1 1 1 1 1 1 1 1 1 1 1 1</td>	1 1 1 1 1 1 1 1 1 1 1 1 1 1
3028         Aspen Grove Ln         1           3034         Aspen Grove Ln         2           3038         Aspen Grove Ln         1           3042         Aspen Grove Ln         1           3046         Aspen Grove Ln         2           3047         Aspen Grove Ln         3           3048         Aspen Grove Ln         3           3049         Aspen Grove Ln         3           3040         Aspen Grove Ln         3           3041         Blackhawk Rd         1           3042         Aspen Grove Ln         3           3044         Hawk Feather Cir         Blackhawk Rd         1           3042         Waterside St         3         9122 (rontage           2010         Waterside St         2         9121 (rontage           2010         Waterside St         2         921 (rontage           3020         Waterside St         2         921 (rontage           3011         Blackhawk Rd         1         SV comer of           3020         Derning Way         1         3           3010         Derning Way         1         3           3010         Derning Way         1         3<	1 1 1 1 1 1 1 1 1 1 1 1 1 1
2034         Aspen Grove Ln         1           2038         Aspen Grove Ln         1           2042         Aspen Grove Ln         1           2046         Aspen Grove Ln         2           2124         Aspen Grove Ln         3           43         Hawk Feather Cir         Blackhawk Rd         1           2122         Waterside St         2         9118 frontage           2122         Waterside St         2         9118 frontage           2122         Waterside St         1         9102 frontage           2201         Waterside St         1         9117 frontage           2201         Waterside St         1         91179119 fro           2201         Waterside St         1         91179119 fro           2201         Waterside St         1         91179119 fro           2201         Waterside St         1         9179119 fro           2202         Waterside St         1         SW corner of           2302         Derning Way         1         greenway fror           744         Heartland Tri         2         1           234         Derning Way         1         1           240         D	1 1 1 1 1 1 1 1 1 1 1 1 1 1
2042         Aspen Grove Ln         1           2046         Aspen Grove Ln         2           2124         Aspen Grove Ln         3           2124         Aspen Grove Ln         3           23         Hawk Feather Cir         Blackhawk Rd         1           2122         Waterside St         1         9110 frontage           2122         Waterside St         2         9118 frontage           2122         Waterside St         3         9122 frontage           2201         Waterside St         3         9243 frontage           2201         Waterside St         1         9117/9119 fro           2121         Derning Way         1         1           2010         Blackhawk Rd         1         SW comer of           002         Derning Way         1         1           334         Deming Way         1         1           701         Heartland Trl         1         1           701	1 1 14 Blackhawk Rd 1 1 1 1 1 1 1 1 1 1 1 1 1
2046         Aspen Grove Ln         3           43         Hawk Feather Cir         Blackhawk Rd         1           43         Hawk Feather Cir         Blackhawk Rd         1           2122         Waterside St         1         9110 frontage           2122         Waterside St         2         9118 frontage           2122         Waterside St         3         9122 frontage           2201         Waterside St         3         9243 frontage           2201         Waterside St         2         9121 frontage           2201         Waterside St         1         9117/9119 fro           240         Derning Way         13         1           211         Derning Way         1         1           212         Derning Way         1         1           210         Derning Way         1         1           211         Derning Way         1         1           212         Derning Way         1         1           214         Heartland Trl         Deming Way         1           215         Derning Way         9         1           2101         Derning Way         1         1 <t< td=""><td>1 14 Blackhawk Rd 1 1 14 Blackhawk Rd 1 1 1 1 1 1 1 1 1 1 1 1 1 1</td></t<>	1 14 Blackhawk Rd 1 1 14 Blackhawk Rd 1 1 1 1 1 1 1 1 1 1 1 1 1 1
2124       Aspen Grove Ln       3         43       Hawk Feather Cir       Blackhawk Rd       1         3901       Blackhawk Rd       1       9110 frontage         3122       Waterside St       2       9118 frontage         2122       Waterside St       2       9118 frontage         2122       Waterside St       3       9122 frontage         2240       Waterside St       3       9243 frontage         2201       Waterside St       2       9121 frontage         2020       Waterside St       2       9121 frontage         2020       Waterside St       1       9117/9119 fro         1240       Derning Way       1       1         2030       Waterside St       1       9117/9119 fro         1240       Derning Way       1       1         1210       Derning Way       1       1         1212       Derning Way       1       1         1214       Derning Way       1       1         1214       Heartland Trl       Derning Way       1         1201       Derning Way       2       1         1201       Derning Way       2       1      <	14 Blackhawk Rd 1 1 1 1 1 1 1 1 1 1 1 1 1 1 1 1 1 1 1
43       Hawk Feather Cir       Blackhawk Rd       1       across from 9         9901       Blackhawk Rd       1       9110 frontage         9122       Waterside St       2       9118 frontage         91242       Waterside St       3       9122 frontage         9120       Waterside St       3       9243 frontage         9201       Waterside St       2       9111 frontage         9201       Waterside St       2       9121 frontage         9201       Waterside St       2       9121 frontage         9201       Waterside St       1       9117/9119 fro         1240       Derning Way       1       1         1241       Deming Way       1       1         1242       Deming Way       1       1         1241       Deming Way       1       1         1242       Deming Way       1       1         1244       Heartland Trl       Deming Way       9         1255       Deming Way       2       1         1261       Deming Way       5       1         1277       Deming Way       5       1         1285       Fourier Dr       1	14 Blackhawk Rd 1 1 1 1 1 1 1 1 1 1 1 1 1 1 1 1 1 1 1
Biocknawk Rd         1           9122         Waterside St         2         9110 frontage           9122         Waterside St         2         9118 frontage           9122         Waterside St         3         9122 frontage           9201         Waterside St         1         9110 frontage           9201         Waterside St         1         9112 frontage           9201         Waterside St         2         9121 frontage           9201         Waterside St         1         9117/9119 fro           9201         Waterside St         1         9117/9119 fro           121         Deming Way         1         1           1210         Deming Way         1         1           1211         Deming Way         1         1           1212         Deming Way         1         1           1211         Deming Way         1         1           1211         Deming Way         2         1           1211         Dem	1 1 1 1 1 1 1 1 1 1 1 1 1 1 1 1 1 1 1
P122       Waterside St       2       9118 frontage         P122       Waterside St       3       9122 frontage         P201       Waterside St       1       9243 frontage         P201       Waterside St       2       9121 frontage         P201       Waterside St       2       9121 frontage         P201       Waterside St       2       9121 frontage         P201       Waterside St       1       9117/9119 fro         P201       Deming Way       13       3         Particle St       1       SW comer of       1002         Deming Way       1       greenway fron       7         744       Heartland Trl       Deming Way       9       80         901       Deming Way       1       1       1         901       Deming Way       1       1       1         1209       Deming Way       1       1       1         1209       Deming Way       1       1       1         1209       Deming Way       5       1       1         1209       Deming Way       5       1       1         1217       Deming Way       5       1       1 <td>1 1 1 1 tage, Old Sauk corner 1</td>	1 1 1 1 tage, Old Sauk corner 1
B122       Waterside St       3       9122 frontage         B240       Waterside St       1       2         B201       Waterside St       2       9121 frontage         B201       Waterside St       1       9117/9119 fro         B240       Deming Way       1       1         B212       Deming Way       1       1         B121       Deming Way       1       1         B122       Deming Way       1       1         B121       Deming Way       1       1         B122       Deming Way       1       1         B124       Deming Way       1       1         B126       Deming Way       2       1         B120       Deming Way       2       1         B120       Deming Way       1       1         B120       Deming Way       5       1         B120       Deming Way       5       1         B120       Deming Way       2       1	1 1 1 1 tage, Old Sauk corner 1
2240       Waterside St       1         2201       Waterside St       3       9243 frontage         2201       Waterside St       2       9121 frontage         2201       Waterside St       1       9117/9119 fro         1240       Deming Way       1       1         1212       Deming Way       13       3         3701       Blackhawk Rd       1       SW comer of         1002       Deming Way       1       greenway from         744       Heartland Trl       Deming Way       7         720       Heartland Trl       1       1         701       Deming Way       9       1         901       Deming Way       1       1         912       Deming Way       1       1         920       Deming Way       2       1         921       Deming Way       2       1         9225       Fourier Dr       1       1         9245       Fourier Dr       1       1 <td>1 1 1 tage, Old Sauk corner 1</td>	1 1 1 tage, Old Sauk corner 1
9201       Waterside St       3       9243 frontage         9201       Waterside St       2       9121 frontage         9201       Waterside St       1       9117/9119 fro         1240       Deming Way       1       1         1212       Deming Way       13       13         1212       Deming Way       13       13         1212       Deming Way       1       14         1212       Deming Way       1       14         1212       Deming Way       1       17         1214       Heartland Trl       Deming Way       7         1204       Heartland Trl       1       1         1207       Heartland Trl       1       1         1201       Deming Way       9       1         1201       Deming Way       2       1         1201       Deming Way       1       1         1202       Deming Way       1       1         1203       Deming Way       5       1         1217       Deming Way       5       1       1         1225       Dourier Dr       1       1       1         1232       Fourier Dr <td>1 1 tage, Old Sauk corner 1</td>	1 1 tage, Old Sauk corner 1
9201         Waterside St         2         9121 frontage           9201         Waterside St         1         9117/9119 fro           1240         Derning Way         13         12           1212         Derning Way         13         13           1212         Derning Way         13         13           1212         Derning Way         1         14           1212         Derning Way         1         14           1212         Derning Way         1         15           1213         Blackhawk Rd         1         SW corner of           1202         Derning Way         1         17           1203         Deming Way         1         17           1204         Heartland Trl         1         1           1201         Heartland Trl         1         1           1201         Derning Way         9         1           1201         Derning Way         1         1           1209         Derning Way         1         1           121         Derning Way         5         1           121         Derning Way         2         1           1225         Fourier	tage, Old Sauk corner 1
9201         Waterside St         1         9117/9119 fro           1240         Derning Way         1         1           1212         Derning Way         13         3           1212         Derning Way         1         1         SW comer of           1002         Derning Way         1         1         SW comer of           101         Blackhawk Rd         1         2         1           102         Derning Way         1         greenway from         1           1034         Derning Way         9         1         1           104         Heartland Trl         1         1         1           1050         Derning Way         9         801         Derning Way         9           101         Derning Way         1         1         1         1           101         Derning Way         1         1         1         1           101         Derning Way         5         1         1         1           1020         Derning Way         5         1         1         1           1217         Derning Way         5         1         1         1         1	
212       Deming Way       13         701       Blackhawk Rd       1       SW comer of         002       Deming Way       1       greenway from         334       Daming Way       1       greenway from         744       Heartland Trl       2       7         720       Heartland Trl       2       7         721       Heartland Trl       1       1         701       Deming Way       9       8         701       Deming Way       9       8         701       Deming Way       9       8         701       Deming Way       1       1         701       Deming Way       2       1         901       Deming Way       2       1         901       Deming Way       5       1         202       Deming Way       5       2         2155       Deming Way       2       2         2255       Fourier Dr       1       1         222       Fourier Dr       1       2         232       Fourier Dr       1       1         232       Fourier Dr       1       1         242       Fouri	
701       Blackhawk Rd       1       SW comer of         002       Deming Way       1       greenway from         334       Deming Way       1       greenway from         744       Heartland Trl       Deming Way       7         720       Heartland Trl       2       7         71       Heartland Trl       1       1         701       Deming Way       9       9         801       Deming Way       9       1         701       Deming Way       1       1         901       Deming Way       2       1         901       Deming Way       1       2         901       Deming Way       5       2         905       Deming Way       5       2         255       Deming Way       1       2         277       Deming Way       2       2         255       Fourier Dr       1       2         242       Fourier Dr       1       2         232       Fourier Dr       1       2         242       Fourier Dr       3       2         210       Fourier Dr       3       2         22	2
002         Deming Way         1         greenway from           934         Daming Way         1         greenway from           744         Heartland Trl         Deming Way         7           720         Heartland Trl         2           701         Heartland Trl         1           701         Heartland Trl         1           701         Heartland Trl         1           701         Deming Way         9           801         Deming Way         9           801         Deming Way         2           901         Deming Way         1           902         Deming Way         5           255         Deming Way         5           255         Fourier Dr         1           242         Fourier Dr         1           242         Fourier Dr         1           232         Fourier Dr         1           232         Fourier Dr         1           241         Fourier Dr         1           255         Equifer Dr         1           210         Fourier Dr         1           211         Fourier Dr         1           212<	2
934         Deming Way         1         greenway from           744         Heartland Trl         Deming Way         7         7           720         Heartland Trl         2         7           701         Heartland Trl         1         7           701         Heartland Trl         1         1           701         Deming Way         9         8           801         Deming Way         9         1           901         Deming Way         2         1           901         Deming Way         1         1           909         Deming Way         5         1           209         Deming Way         5         1           217         Deming Way         5         1           225         Deming Way         2         1           232         Fourier Dr         1         1           242         Fourier Dr         1         1           212         Fourier Dr         1         1           212         Fourier Dr         1         1           212         Fourier Dr         1         1           202         Excelsior Dr         1	lackhawk and Deming Way 2
744       Heartland Trl       Deming Way       7         720       Heartland Trl       2         701       Heartland Trl       1         701       Deming Way       9         801       Deming Way       2         901       Deming Way       2         901       Deming Way       1         209       Deming Way       1         209       Deming Way       5         255       Deming Way       5         289       Deming Way       2         255       Fourier Dr       1         242       Fourier Dr       1         232       Fourier Dr       1         242       Fourier Dr       1         252       Fourier Dr       1         242       Fourier Dr       1         242       Fourier Dr       1         252       Fourier Dr       1         210       Fourier Dr       1         211       Fourier Dr       3         220       Excelsior Dr       1         230       Fourier Dr       1         24001       Fourier Dr       1         25       1       <	
701       Heartland Trl       1         701       Deming Way       9         801       Deming Way       1         901       Deming Way       2         901       Deming Way       1         901       Deming Way       1         901       Deming Way       1         902       Deming Way       5         1265       Deming Way       5         1277       Deming Way       5         1289       Deming Way       2         1277       Deming Way       2         1285       Fourier Dr       1         1242       Fourier Dr       1         1242       Fourier Dr       1         1222       Fourier Dr       1         1212       Fourier Dr       1         1212       Fourier Dr       3         1202       Excelsior Dr       1         1301       Fourier Dr       1         1401       Fourier Dr       1         1502       Excelsior Dr       1         1603       Fourier Dr       2         1704       Fourier Dr       2         1705       Fourier Dr       1<	2
701       Deming Way       9         801       Deming Way       1         901       Deming Way       2         001       Deming Way       1         209       Deming Way       5         255       Deming Way       5         277       Deming Way       5         288       Deming Way       5         289       Deming Way       2         255       Fourier Dr       1         242       Fourier Dr       1         232       Fourier Dr       1         242       Fourier Dr       1         212       Fourier Dr       1         212       Fourier Dr       1         212       Fourier Dr       3         210       Fourier Dr       1         210       Fourier Dr       1         2102       Éxcelsior Dr       Fourier Dr         2101       Fourier Dr       1         213       Fourier Dr       1         214       John Q Hammons Dr       3         223       Quo       John Q Hammons Dr       3         224       John Q Hammons Dr       3         235 <td< td=""><td>2</td></td<>	2
801         Deming Way         1           901         Deming Way         2           001         Deming Way         1           209         Deming Way         5           209         Deming Way         5           255         Deming Way         1           277         Deming Way         5           289         Deming Way         2           255         Fourier Dr         1           242         Fourier Dr         1           232         Fourier Dr         3           2302         Excelsior Dr         Fourier Dr           201         Fourier Dr         1           999         Fourier Dr         1           1013         Fourier Dr         2           2001         Fourier Dr         2           201         John Q Hammons Dr         3           221         John Q Hammons Dr         3           232         John Q Hammons Dr         1	2
901         Deming Way         2           1001         Deming Way         1           1209         Deming Way         5           1255         Deming Way         5           1289         Deming Way         2           1283         Deming Way         2           1284         Fourier Dr         1           1242         Fourier Dr         1           1212         Fourier Dr         1           110         Fourier Dr         3           1202         Éxcelsior Dr         Fourier Dr           130         Fourier Dr         1           101         Fourier Dr         1           102         Fourier Dr         2           103         Fourier Dr         2           1041         Fourier Dr         4	2
001         Deming Way         1           209         Deming Way         5           255         Deming Way         5           289         Deming Way         5           289         Deming Way         2           280         Deming Way         2           281         Fourier Dr         1           222         Fourier Dr         1           212         Fourier Dr         1           210         Fourier Dr         3           2202         Excelsior Dr         1           230         John Q Hammons Dr         2           200         John Q Hammons Dr         3           223         John Q Hammons Dr         1           235         John Q Hammons Dr         1           245         John Q Hammons Dr         1      <	2
255       Deming Way       1         1277       Deming Way       5         1289       Deming Way       2         1255       Fourier Dr       1         1242       Fourier Dr       2         1232       Fourier Dr       1         1242       Fourier Dr       1         1232       Fourier Dr       1         1242       Fourier Dr       1         1212       Fourier Dr       1         1212       Fourier Dr       3         110       Fourier Dr       3         1202       Éxcelsior Dr       Fourier Dr         1302       Éxcelsior Dr       1         1999       Fourier Dr       2         1001       Fourier Dr       1         1013       Fourier Dr       2         1001       Fourier Dr       2         1001       Fourier Dr       4         121       John Q Hammons Dr       3         123       John Q Hammons Dr       1         13617       Excelsior Dr       1	2
277         Deming Way         5           289         Deming Way         2           285         Fourier Dr         1           242         Fourier Dr         2           232         Fourier Dr         1           222         Fourier Dr         1           221         Fourier Dr         1           222         Fourier Dr         1           221         Fourier Dr         1           212         Fourier Dr         5           210         Fourier Dr         3           2022         Excelsior Dr         Fourier Dr           30202         Excelsior Dr         Fourier Dr           3099         Fourier Dr         1           1013         Fourier Dr         1           1020         John Q Hammons Dr         2           200         John Q Hammons Dr         3           221         John Q Hammons Dr         3           223         John Q Hammons Dr         1           3617         Excelsior Dr         1	2
289         Deming Way         2           2255         Fourier Dr         1           242         Fourier Dr         2           232         Fourier Dr         1           232         Fourier Dr         1           232         Fourier Dr         1           232         Fourier Dr         1           212         Fourier Dr         1           210         Fourier Dr         5           210         Fourier Dr         1           3202         Excelsior Dr         Fourier Dr           3202         Excelsior Dr         1           999         Fourier Dr         1           1013         Fourier Dr         1           102         Fourier Dr         2           2001         Fourier Dr         1           109         Fourier Dr         2           2001         John Q Hammons Dr         3           221         John Q Hammons Dr         3           223         John Q Hammons Dr         1           23617         Excelsior Dr         2	.2
1255       Fourier Dr       1         1242       Fourier Dr       2         1232       Fourier Dr       1         1222       Fourier Dr       1         1212       Fourier Dr       5         1210       Fourier Dr       1         110       Fourier Dr       3         3202       Excelsior Dr       Fourier Dr         110       Fourier Dr       1         999       Fourier Dr       1         1011       Fourier Dr       1         1020       John Q Hammons Dr       2         1000       John Q Hammons Dr       3         1253       John Q Hammons Dr       1         1263       John Q Hammons Dr       2         1263       John Q Hammons Dr       2	2
1242       Fourier Dr       2         1232       Fourier Dr       1         1212       Fourier Dr       5         1212       Fourier Dr       5         1210       Fourier Dr       1         110       Fourier Dr       3         1202       Excelsior Dr       Fourier Dr         1302       Excelsior Dr       Fourier Dr         1031       Fourier Dr       1         1041       Fourier Dr       1         1053       Fourier Dr       1         1061       Fourier Dr       1         1073       Fourier Dr       1         108       Fourier Dr       2         1200       John Q Hammons Dr       2         1201       John Q Hammons Dr       3         1253       John Q Hammons Dr       1         1254       John Q Hammons Dr	2
1232       Fourier Dr       1         1222       Fourier Dr       1         1212       Fourier Dr       5         1210       Fourier Dr       5         110       Fourier Dr       1         1202       Excelsior Dr       Fourier Dr         1302       Excelsior Dr       Fourier Dr         1001       Fourier Dr       1         1013       Fourier Dr       1         1010       Fourier Dr       1         1020       John Q Hammons Dr       2         1200       John Q Hammons Dr       3         1253       John Q Hammons Dr       1         1263       John Q Hammons Dr       1         1264       John Q Hammons Dr       1         1265       John Q Hammons Dr       2         1264       John Q Hammons Dr       1         1265       John Q Hammons Dr       1         1265       John Q Hammons Dr       1         1264       John Q Hammons Dr       1         1265       John Q Hammons Dr       1         1265       John Q Hammons Dr       1         1264       Lexelslor Dr       2	2
212         Fourier Dr         5           210         Fourier Dr         1           110         Fourier Dr         3           2020         Éxcelsior Dr         Fourier Dr           2020         Éxcelsior Dr         Fourier Dr           999         Fourier Dr         2           001         Fourier Dr         1           103         Fourier Dr         1           109         Fourier Dr         2           200         John Q Hammons Dr         Fourier Dr           221         John Q Hammons Dr         3           225         John Q Hammons Dr         1           3617         Excelsior Dr         2	2
210         Fourier Dr         1           110         Fourier Dr         3           202         Excelsior Dr         Fourier Dr           999         Fourier Dr         2           001         Fourier Dr         1           013         Fourier Dr         1           109         Fourier Dr         2           200         John Q Hammons Dr         2           221         John Q Hammons Dr         3           253         John Q Hammons Dr         1           3517         Excelsior Dr         2	2
I110         Fourier Dr         3           3202         Excelsior Dr         Fourier Dr         1           999         Fourier Dr         2         2           1001         Fourier Dr         1         1           1013         Fourier Dr         1         1           1009         Fourier Dr         2         1           1009         Fourier Dr         2         1           1200         John Q Hammons Dr         Fourier Dr         4           1221         John Q Hammons Dr         3         3           1253         John Q Hammons Dr         1         1           3517         Excelsior Dr         2         2	2
3202         Excelsion Dr         Fourier Dr         1           999         Fourier Dr         2           1001         Fourier Dr         1           1013         Fourier Dr         1           109         Fourier Dr         2           1009         Fourier Dr         2           1200         John Q Hammons Dr         4           1221         John Q Hammons Dr         3           1253         John Q Hammons Dr         1           3617         Excelsior Dr         2	2
999         Fourier Dr         2           001         Fourier Dr         1           013         Fourier Dr         1           109         Fourier Dr         2           200         John Q Hammons Dr         4           221         John Q Hammons Dr         3           253         John Q Hammons Dr         1           3617         Excelsior Dr         2	2
013         Fourier Dr         1           109         Fourier Dr         2           200         John Q Hammons Dr         Fourier Dr         4           221         John Q Hammons Dr         3         3           253         John Q Hammons Dr         1         1           3517         Excelsior Dr         2         2	2
109         Fourier Dr         2           100         John Q Hammons Dr         Fourier Dr         4           101         John Q Hammons Dr         3         3           1253         John Q Hammons Dr         1         1           1517         Excelsior Dr         2         1	2
200         John Q Hammons Dr         Fourier Dr         4           221         John Q Hammons Dr         3         3           253         John Q Hammons Dr         1         1           3517         Excelsior Dr         2         2	2
221         John Q Hammons Dr         3           253         John Q Hammons Dr         1           3517         Excelsior Dr         2	2
John Q Hammons Dr         1           3617         Excelsior Dr         2	2
3517 Excelsior Dr 2	2
2501 Excelsion Dr	22
	2
3401 Excelsion Dr 1	2
3301         Excelsion Dr         1           3201         Excelsion Dr         6	
3201 Excelsion Dr 5	2
3021 Excelsion Dr 3	2
0007 Excelsior Dr 1	
3001 Excelsior Dr 5	2 2
8000 Excelsior Dr 4	2 2 2 2 2 2 2 2
3020         Excelsion Dr         1           3030         Excelsion Dr         1	2 2 2 2 2 2

			# of		Area
	Address	Frontage	Sawcuts	Comments	(see map
8150	Excelsior Dr		2		2
8202	Excelsior Dr		4		2
8308	Excelsior Dr		1	greenway frontage	2
8310	Excelsior Dr		1		2
917	Deming Way	Excelsior Dr	1		2
801	Deming Way	Excelsior Dr	1		2
8210	Old Sauk Rd		1	Water Utility building	2
8302	Old Sauk Rd		1		2
	Old Sauk Rd		1		
8402	· · · · · · · · · · · · · · · · · · ·				2
8422	Old Sauk Rd		1		2
8450	Old Sauk Rd		2		2
8501	Old Sauk Rd		1		2
8301	Old Sauk Rd		1		2
640	Junction Rd	Old Sauk Rd	1		2
650	Junction Rd	Old Sauk Rd	1	greenway frontage, SW corner Junction and Old Sauk	2
641	Junction Rd	Old Sauk Rd	1	across from Excelsior Dr extended	2
8000	Excelsior Dr	Old Sauk Rd	2		2
650	Samuel Dr		2		2
602	Samuel Dr		2		2
8601	Blackwolf Dr	Samuel Dr	1		2
8602	Wood Violet Way	Samuel Dr	1		2
406	Samuel Dr		1	430 frontage	2
517	Samuel Dr		1		2
601	Samuel Dr		1	607 frontage	2
621	Samuel Dr		1		2
631	Samuel Dr		1		2
8314	Blackwolf Dr		2		2
8318	Blackwolf Dr		2		2
8402	Blackwolf Dr		2		2
8406	Blackwolf Dr		1		2
8418	Blackwolf Dr		2		2
8422	Blackwolf Dr		1		2
8426	Blackwolf Dr		2	· · · · · · · · · · · · · · · · · · ·	2
8434	Blackwolf Dr		1		2
8506	Blackwolf Dr		1		2
517	Samuel Dr	Blackwolf Dr	1		2
450	Augusta Dr	Blackwolf Dr	1		2
8433	Blackwolf Dr		5		2
8429	Blackwolf Dr		1		2
8417	Blackwolf Dr		2		2
8409	Blackwolf Dr		1		2
8321	Blackwolf Dr		1	outlot frontage, SW comer Blackwolf and Bay Hill	2
8303	Blackwolf Dr		1		2
8301	Blackwolf Dr		1		2
			1	· · · · · · · · · · · · · · · · · · ·	
8302	Blackwolf Dr				2
8306	Blackwolf Dr		3		2
8312	Blackwolf Dr		1		2
512	Meadow Rose Ln		1		2
424	Meadow Rose Ln		1		2
406	Meadow Rose Ln		1		2
8635	Blackwolf Dr		1		2
8627	Blackwolf Dr		1		2
8619	Blackwolf Dr		1		2
8609	Blackwolf Dr		1		2
327	Samuel Dr		1		2
418	Augusta Dr		1		2
301	Augusta Dr		1		2
8433	Oakmont Dr		8		2
8421	Oakmont Dr		2	······································	2
8417	Oakmont Dr		2		2
8405	Oakmont Dr		1		
					2
8401	Oakmont Dr	Onlymont/On-the Dire	1	usellower between Onlyment Densel On-Ma Disc. 7	2
8321	Blackwolf Dr	Oakmont/Castle Pines	1	walkway between Oakmont Dr and Castle Pines Dr	2
8402	Castle Pines Dr		1		2
8406	Castle Pines Dr		1		2
8408	Castle Pines Dr		1		2
8418	Castle Pines Dr		1	· .	2
8422	Castie Pines Dr		1		2
8429	Castie Pines Dr		1		2
8425	Castle Pines Dr		1 1	· · · · · · · · · · · · · · · · · · ·	2
8421	Castle Pines Dr	· ·	2		2
8417	Castle Pines Dr		2		2
8409	Castle Pines Dr		5	· · · · · · · · · · · · · · · · · · ·	2
8406	Oakmont Dr		1		2
	Californi DI				1 4

DISTRICT 9 SAWCUTS - CONTRACT #8369							
	Address		# of	Comments	Area		
		Frontage	Sawcuts	Comments	(see map		
8434	Oakmont Dr		5		2		
8437	Elderberry Rd		. 2	· · · · · · · · · · · · · · · · · · ·	2		
8417	Elderberry Rd		1		2		
8409	Elderberry Rd		3		2		
250 242	Harbour Town Dr Harbour Town Dr		1		2		
236	Harbour Town Dr		2		2		
8317	Elderberry Rd		4		2		
278	Junction Rd	Elderberry Rd	4	· · · · · · · · · · · · · · · · · · ·	2		
301	Harbour Town Dr	Elderberry Rd	4		2		
338	Harbour Town Dr		1		2		
334	Harbour Town Dr		1 -		2		
326	Harbour Town Dr		1		2		
322	Harbour Town Dr		1		2		
433 `	Cherry Hill Dr		1		2		
8330	Inverness Dr		1	· · · · · · · · · · · · · · · · · · ·	2		
B321	Blackwolf Dr	Bay Hill Dr	1		2		
410	Bay Hill Dr		1		2		
406	Bay Hill Dr		1		2		
441	Bay Hill Dr		1		2		
_461 3309	Bay Hill Dr Inverness Dr		1		2		
434	Cherry Hill Dr		1		2		
314	Harbour Town Dr		2		2		
8402	Elderberry Rd		1	······································	2		
3422	Elderberry Rd		1 1		2		
3434	Elderberry Rd		1		2		
301	Augusta Dr		1		2		
202	Junction Rd		2	1 at ramp	2		
122	Junction Rd		1		2		
125 -	Junction Rd		2		2		
201	Junction Rd		2	1 at each ramp	2		
7944	Tree Ln		4		3		
7990 W	Oakbrook Cir		3	outlot on westside or Oakbrook Cir	3		
7889 E	Oakbrook Cir	S High Point Rd	11	outlot on eastside of Oakbrook Cir and northside Tree	3		
7889 E		Tree Ln	1	outlot on eastside of Oakbrook Cir and northside Tree	3		
7885 E			3		3		
7869 E			1		3		
7861 E		_	1		3		
7857 E 7845 E			2		3		
7845 E		S High Point Rd	7		3		
7841 E					3		
	Oakbrook Cir		1		3		
	Oakbrook Cir	S High Point Rd	1		3		
	Oakbrook Cir		1		3		
	Oakbrook Cir		1		3		
	Oakbrook Cir		8		3		
	Oakbrook Cir	S High Point Rd	2		3		
	Oakbrook Cir		2		3		
7814 W	Oakbrook Cir		1		3		
7822 W	Oakbrook Cir		2		3		
	Oakbrook Cir		4		3		
	Oakbrook Cir		3		3		
	Oakbrook Cir		1		3		
	Oakbrook Cir		1		3		
	Oakbrook Cir		4		3		
	Oakbrook Cir		1	······································	3		
	Oakbrook Cir		1	· · · · · · · · · · · · · · · · · · ·	3		
· · · · · · · · · · · · · · · · · · ·	Oakbrook Cir		1 2		3		
	/ Oakbrook Cir / Oakbrook Cir		3	· · · · · · · · · · · · · · · · · · ·	3		
			1		3		
	/ Oakbrook Cir / Oakbrook Cir		2		3		
	Oakbrook Cir		3	1	3		
	Oakbrook Cir		1		3		
	Oakbrook Cir		1 1	·····	3		
	Oakbrook Cir		1 1		3		
2	Sandy Ct	W Oakbrook Cir	2		3		
	Oakbrook Cir		1		3		
7949	Oakbrook Cir		2	· · · · · · · · · · · · · · · · · · ·	3		
	Oakbrook Cir		1. 1		1 2		
7937	Oakbrook Cir Oakbrook Cir	2 · · · · · · · · · · · · · · · · · · ·	2		3		

Address	Frontage	# of	Comments	Area
		Sawcuts	Coniments	(see map
2 Oak Glen Ct 7825 W Oakbrook Cir	W Oakbrook Cir	2		3
7825 W Oakbrook Cir		2		3
7817 W Oakbrook Cir 7817 W Oakbrook Cir	E Oakbrook Cir	1		3
7810 E Oakbrook Cir		1	· · · · · · · · · · · · · · · · · · ·	3
7814 E Oakbrook Cir		1	······································	3
7818 E Oakbrook Cir		2		3
7830 E Oakbrook Cir		1		3
7838 E Oakbrook Cir		1	· · · · · · · · · · · · · · · · · · ·	3
7846 E Oakbrook Cir		1		3
7866 E Oakbrook Cir		2		3
1 Sandy Ct	E Oakbrook Cir	2		3
7941 Tree Ln		4		3
7835 Tree Ln		1		3
7835 Tree Ln	S High Point Rd	1	204 frontage	3
7835 Tree Ln	S High Point Rd	1	216 frontage	3
7835 Tree Ln	S High Point Rd	1	218 frontage	3
7835 Tree Ln	S High Point Rd	1	220 frontage	3
7891 Tree Ln	S High Point Rd	1	greenway frontage	3
7812 Mineral Point Rd		4		3
7812 Mineral Point Rd	S High Point Rd	4	· · · · · · · · · · · · · · · · · · ·	3
7812 Mineral Point Rd	Tree Ln	4		3
7700 Mineral Point Rd	S High Point Rd	1		3
7700 Mineral Point Rd	Westward Way	2		3
202 Randolph Dr	S High Point Rd	2	1 at corner High Point and Tree Ln	3
202 Randolph Dr	Tree Ln	1		3
202 Randolph Dr		7		3
7502 Westward Way		2		3
7530 Westward Way		2		3
7618 Westward Way		1		3
7610 Mineral Point Rd	Westward Way	1		3
7530 Mineral Point Rd	Westward Way	1		3
210 S Westfield Rd	Randolph Dr	4		3
7433 Tree Ln	Randolph Dr	11	201 Randolph frontage, top of ramp	3
7433 Tree Ln		1	7445 frontage	3
7433 Tree Ln		2	7441 frontage	3
7433 Tree Ln		2	7365 frontage	3
7433 Tree Ln		3	between 7363 and 7345 frontages	3
7433 Tree Ln		2	7341 frontage	3
7101 Tree Ln			1 Red Oak Tri frontage	3
7101 Tree Ln		1	11 Winterberry Trl frontage	3
7101 Tree Ln		2	3 Honey Locust Trl frontage	3
7012 Tree Ln		1	7020 frontage	3
101 S Westfield Rd	Tree Ln	1	26 Bayberry Trl frontage	3
101 S Westfield Rd	Tree Ln	1	22 Bayberry Tri frontage	3
125 S Westfield Rd	Tree Ln	1	2 Pin Oak Trl frontage	3
125 S Westfield Rd	Tree Ln	6	9 White Pine Trl frontage up to Westfield/Tree corner	3
7302 Tree Ln		4	7301 Cedar Creek Trl frontage	3
7302 Tree Ln 7302 Tree Ln		3	143 Pine Ridge Tri frontage	3
7302 Tree Ln 7510 Tree Ln		1	7438 Cedar Creek Trl frontage 7526 frontage	3
7510 Tree Ln 7510 Tree Ln			7534 frontage	3
		5	park frontage	3
7702 Tree Ln 126 S High Point Rd		2	greenway frontage north of park	3
7721 Gray Fox Trl	S High Point Rd	6	outlot frontage north of greenway up to Gray Fox Tri	3
7721 Gray Pox III 7713 Brule St		3	I General and the second of green way up to Gray Fox In	3
1 Brule Cir				3
21 Brule Cir		1	······································	3
25 Brule Cir		1		3
1 E Geneva Cir	Sauk Creek Dr	2		3
201 Sauk Creek Dr		3	· · · · · · · · · · · · · · · · · · ·	3
1 St. Lawrence Cir	Sauk Creek Dr	2		3
2 St. Lawrence Cir	Sauk Creek Dr	2		3
213 Sauk Creek Dr		2		3
217 Sauk Creek Dr		2		3
225 Sauk Creek Dr		2		3
405 Sauk Creek Dr		1		3
501 N High Point Rd		4		3
501 N High Point Rd	Sauk Creek Dr	1		3
406 Sauk Creek Dr		1		3
318 Sauk Creek Dr		1		3
314 Sauk Creek Dr		1		3
310 Sauk Creek Dr		1		3
2 Plover Cir	Sauk Creek Dr	3		3
		2		3

		DISTRICT	SAWCHTS	- CONTRACT #8369	
	Address	Frontage	# of	Comments	Area
210	Sauk Creek Dr		Sawcuts		(see ma 3
	Geneva Cir	Sauk Creek Dr	1		3
	Geneva Cir	Sauk Creek Dr	2		3
7702	Brule St	Cault Oracli Da	1		3
7702 113 N	Brule St High Point Rd	Sauk Creek Dr	2		3
	High Point Rd		1		3
	High Point Rd		2		3
201 N			2		3
	High Point Rd High Point Rd		2	· · · · · · · · · · · · · · · · · · ·	3
	High Point Rd		1		3
	High Point Rd	4 f 1	1		3
	High Point Rd		1		3
	High Point Rd		1 2		3
	High Point Rd High Point Rd		2		3
7713	Old Sauk Rd	N High Point Rd	2	greenway frontage up to High Pt and Old Sauk corner	3
7705	Old Sauk Rd		1	7705/7707 frontage	3
7657	Farmington Way	Old Cards Dat	2	heakeide of enertherest a part in Culture	3
502 N 650 N	High Point Rd High Point Rd	Old Sauk Rd Old Sauk Rd	1	backside of apartments next to Subway	3
502 N			1	516 frontage	3
502 N	High Point Rd		2	506 frontage	3
	High Point Rd		2	502/504 frontage	3
402 N 306	High Point Rd Wolf St	Wolf St	2	park frontage, 1 at top of ramp	3
216	Wolf St		1		3
210	Wolf St		2		3
206	Wolf St		1	· · · · · · · · · · · · · · · · · · ·	3
202 122	Wolf St Wolf St		1 3		3
118	Wolf St		2		3
114	Wolf St		1		3
106	Wolf St	· · · · · · · · · · · · · · · · · · ·	2		3
102	Wolf St				3
7841 7837	Brule St Brule St		1		3
7829	Brule St		2		3
7825	Bruie St		11		3
7821	Brule St		1	· · · · · · · · · · · · · · · · · · ·	3
	Brule St Wolf St		2		3
301	Wolf St		1		3
	High Point Rd		1		3
	High Point Rd		1		3
	High Point Rd		2	······································	3
	High Point Rd High Point Rd		3		3
	High Point Rd		2		3
114 N	High Point Rd		1		3
	High Point Rd	Brule St	1		3
7801 7802 W	Brule St Oakbrook Cir	N High Point Rd	2	1 at top of ramp	3
	Oakbrook Cir	N High Point Rd	3		3
	Westfield Rd		3	Old National Bank	3
	Westfield Rd	· ·	2		3
7649	Farmington Way		1	7651 frontage	3
7637 7629	Farmington Way Farmington Way		1 1	top of ramp	3
7621	Farmington Way		2		3
7613	Farmington Way		2		3
7609	Farmington Way		4		3
7601	Farmington Way		1 3	· · · · · · · · · · · · · · · · · · ·	3
7517 7509	Farmington Way Farmington Way		1		3
7505	Farmington Way		11		3
7429	Farmington Way		1		3
7421	Farmington Way		2		3
7417	Farmington Way	_	1	<u> </u>	3
7409	Farmington Way Farmington Way		2		3
	, anna guon riay		<b>_</b>	the second se	

	+	# of		Area
Address	Frontage	Sawcuts	Comments	(see ma
301 Oldfield Rd		1		3
301 Oldfield Rd	Farmington Way	4		3
302 Oldfield Rd		2		3
426 Farmington Way		2		3
430 Farmington Way		2		3
510 Farmington Way		2		3
514 Farmington Way		2		3
514 Farmington Way	Whitacre Rd	1		
602 Farmington Way		3		3
618 Farmington Way		2		3
2 Canvasback Cir	Farmington Way	1	······································	3
642 Farmington Way		1		3
601 Old Sauk Rd	Farmington Way	13	condos at SE comer Old Sauk and Farmington	3
601 Old Sauk Rd		4	condos at SE corner Old Sauk and Farmington	3
417 Old Sauk Rd			7202 frantage	3
215 Old Sauk Rd 215 Old Sauk Rd		1	7203 frontage	3
	N1Machinel Parl	1	7201 frontage	3
615 Walnut Grove Dr	N Westfield Rd		SE corner of Westfield and Old Sauk	3
615 Walnut Grove Dr	Old Sauk Rd	2	greenspace outlot across from church	3
017 Old Sauk Rd	······································	4	1 at top of ramp	3
001 Old Sauk Rd	Whiteen Dri	1	top of ramp	3
601 Old Sauk Rd	Whitacre Rd	1	across from 7509 Whitacre	3
514 Whitacre Rd		2		3
526 Whitacre Rd		2		3
517 Whitacre Rd		1		3
417 Whitacre Rd	· · · · · · · · · · · · · · · · · · ·	1	7417/7419 frontage	3
413 Whitacre Rd	Oldfield Rd	1	200 00 1 1	3
322 Oldfield Rd		3	322/324 frontage	3
318 Oldfield Rd		2		3
309 Oldfield Rd		1		3
317 Oldfield Rd		2		3
405 Whitacre Rd		11		3
202 N Westfield Rd		1	park frontage	3
102 S Westfield Rd		2	6 Oak Creek Trl frontage	3
110 S Westfield Rd		1		3
150 S Westfield Rd		1	2 Blue Spruce Tri frontage	3
150 S Westfield Rd		3	south of Blue Spruce Trl - private road/driveway	3
150 S Westfield Rd		1	NW corner Westfield and Tree Ln	3
125 S Westfield Rd		3	NE comer Westfield and Tree Ln	3
125 S Westfield Rd		1	1 White Pine Trl frontage	3
125 S Westfield Rd		3	1 Sugar Maple Trl frontage	3
125 S Westfield Rd		1	27 Sugar Maple Tri frontage	3
101 S Westfield Rd		1	1 Red Maple Trl frontage	3
101 S Westfield Rd		2	1 Gray Birch Trl frontage	3
101 S Westfield Rd		3	19 Hemlock Trl frontage	3
9 N Westfield Rd		1		3
7237 Colony Dr	N Westfield Rd	2		3
101 N Westfield Rd		1		3
1 Greenhaven Cir	N Westfield Rd	2		3
201 N Westfield Rd		3		3
213 N Westfield Rd		3		3
7313 Farmington Way		2		3
7215 Old Sauk Rd	N Westfield Rd	2	612 N Westfield frontage	3
7215 Old Sauk Rd	N Westfield Rd	1	610 N Westfield frontage	3
7215 Old Sauk Rd	N Westfield Rd	2	606 N Westfield frontage	3
502 N Westfield Rd		4		3
410 N Westfield Rd		1		3
406 N Westfield Rd		1		3
314 N Westfield Rd		1		3
309 N Westfield Rd		1		3
7321 Whitacre Rd	N Westfield Rd	1		3
7322 Whitacre Rd	N Westfield Rd	1 1		3
409 N Westfield Rd		1,		3
413 N Westfield Rd	·	2	1	3
425 N Westfield Rd		1		3
1 Rye Cir	N Westfield Rd	1		3
601 N Westfield Rd		2		
		4		3
7825 Big Sky Dr 7825 Big Sky Dr			CW append Dig Clay and Link Di	3
		4	SW comer of Big Sky and High Pt	3
	S High Point Rd	5		3
7825 Big Sky Dr				
7825 Big Sky Dr 7869 Big Sky Dr		1		3
7825 Big Sky Dr 7869 Big Sky Dr 7905 Mineral Point Rd		1		3
7825 Big Sky Dr 7869 Big Sky Dr				

	<u> </u>	DISTRICT	CANCUTE	CONTRACT #9260	
			5AVVC015 # of	- CONTRACT #8369	Area
	Address	Frontage	Sawcuts	Comments	(see ma
7802	Big Sky Dr	S High Point Rd	7	-	.3
7815 7717	Mineral Point Rd Mineral Point Rd		3		3
7701	Mineral Point Rd		1		3
7701	Mineral Point Rd	Ganser Way	2		3
7601	Ganser Way		1		3
414	D'onofrio Dr		3	· · · · · · · · · · · · · · · · · · ·	3
7601	Mineral Point Rd		2		3
7601 7617	Mineral Point Rd Mineral Point Rd	Ganser Way	4	backside of Uno's	3
7617	Mineral Point Rd	Ganser Way	5	· · · · · · · · · · · · · · · · · · ·	3
7501	Mineral Point Rd		4		3
7501	Mineral Point Rd	D'onofrio Dr	1		3
410	D'onofrio Dr		1		3
410	D'onofrio Dr	Ganser Way	1	· · · · · · · · · · · · · · · · · · ·	3
409 S 417 S			11	NE comer High Pt and D'onofrio	3
417 S		D'onófrio Dr	2	NE corner High Pt and D'onofrio	3
7475	Mineral Point Rd	D'onofrio Dr	6	shopping mall frontage	3
7475	Mineral Point Rd	West Towne Way	7	backside shopping mall frontage	3
499	D'onofrio Dr		4	NE corner D'onofrio and West Towne Way	3
7483	West Towne Way		3		3
7483 555	West Towne Way Zor Shrine Pl	Zor Shrine Pl	1 4		3
575	Zor Shrine Pl		1		3
1	Point Pl	Zor Shrine Pl	1		3
7502	West Towne Way		2		3
7502	West Towne Way	D'onofrio Dr	2		3
505	D'onofrio Dr		2	505 - 549 frontage	3
581 7401	D'onofrio Dr Mineral Point Rd		6	555 and 583 frontages	3
7349	Mineral Point Rd		2	Зпорко попладе	3
7105	Mineral Point Rd		1		3
7017	Mineral Point Rd		1		3
7017	Mineral Point Rd	S Gammon Rd	1	402 Gammon frontage	3
-7017	Mineral Point Rd	S Gammon Rd	5	418 Gammon frontage	3
66 448 S	West Towne Mall Gammon Rd	S Gammon Rd	2	430 Gammon frontage	3
53	West Towne Mall	S Gammon Rd	4	between mall entrance at Odana and Beitline Hwy	3
7003	Sligo Dr	Mineral Point Rd	3	northside Mineral Pt west of Gammon, new construction	3
7050	Mineral Point Rd		1		3
7206	Mineral Point Rd		1		3
7302	Mineral Point Rd Mineral Point Rd		2	cemetary frontage	3
7408	Mineral Point Rd		2	NE comer Mineral Pt and Randolph	3
7502	Mineral Point Rd		1		3
7530	Mineral Point Rd		4		3_
7610	Mineral Point Rd		2		3
7001	Old Sauk Rd	N Gammon Rd	5	SW corner Old Sauk and Gammon	3
7007	Old Sauk Rd Old Sauk Rd	N Gammon Rd	4	backside of building and wooded lot frontage	3
502 N			3	sentence of Building dite woodog for Holidage	3
406 N			2		3
402 N			4		3
	Gammon Rd		1		3
7002	Farmington Way		1	· · · · · · · · · · · · · · · · · · ·	3
7002 301	Farmington Way Walnut Grove Dr	N Gammon Rd	1	· · · · · · · · · · · · · · · · · · ·	3
301	Walnut Grove Dr		1		3
405	Wainut Grove Dr		1		3
409	Walnut Grove Dr		.1		3
425	Walnut Grove Dr		3		3
429	Walnut Grove Dr		1		3
501 509	Walnut Grove Dr Walnut Grove Dr		1		3
615	Walnut Grove Dr Walnut Grove Dr		1 1	521 frontage	3
615	Wainut Grove Dr		1	607 frontage	3
614	Walnut Grove Dr		1		3
040	Walnut Grove Dr	·	1		3
610	Earthean Oir	Wainut Grove Dr	2	1	3
1	Foxboro Cir	Wanter Crove Di			~
1 518	Walnut Grove Dr		3		3
1			3		3 3 3

Address	Frontage	# of	Comments	Area
		Sawcuts		(see map
410 Walnut Grove Dr		1		3
310 Walnut Grove Dr		2		3
306 Walnut Grove Dr		3		3
014 Farmington Way		1		3
018 Farmington Way		1		3
022 Farmington Way		3		3
2 Stonecrest Cir	Farmington Way	1		3
126 Farmington Way		3		3
210 Farmington Way		1		3
2 Harwood Cir N	Farmington Way	1		3
313 Farmington Way		3		3
301 Farmington Way		1	<u>^</u>	3
125 Farmington Way		2		3
121 Farmington Way		1		3
117 Farmington Way		1		3
113 Farmington Way		3		3
109 Farmington Way		1		3
2 Round Hill Cir	Farmington Way	3		3
210 N Gammon Rd		1		3
206 N Gammon Rd		1		3
202 N Gammon Rd		1		3
110 N Gammon Rd		6	church frontage	3
7002 Colony Dr		1		3
7010 Colony Dr		1		3
7022 Colony Dr		2		3
7102 Colony Dr		1		3
7106 Colony Dr		2		3
2 Colony Cir	Colony Dr	1		3
7210 Colony Dr		3		3
7218 Colony Dr		1	· · · · · · · · · · · · · · · · · · ·	3
7226 Colony Dr		1		3
7230 Colony Dr		1		3
7233 Colony Dr		2	······································	3
7221 Colony Dr		2	· · · · · · · · · · · · · · · · · · ·	3
7217 Colony Dr		1		3
7209 Colony Dr		1		3
7109 Colony Dr		2	······································	3
7105 Colony Dr			······································	3
7103 Colony Dr 7101 Colony Dr		3		3
6 Millistone Rd		1	······································	3
14 Millistone Rd		1		3
26 Millistone Rd		1		3
34 Millistone Rd		1		3
38 Millistone Rd		2	······································	3
42 Millstone Rd		1	· · · · · · · · · · · · · · · · · · ·	3
·····	Millstone Rd	1	across from 54 Milistone Rd	3
the second se	Millstone Rd		across from 50 Millstone Rd	
101 S Westfield Rd		1 4		3
41 Millstone Rd				3
33 Millistone Rd		2		3
21 Millistone Rd				3
17 Millstone Rd		1		3
9 Millstone Rd		3	· · · · · · · · · · · · · · · · · · ·	3
7021 Colony Dr		3		3
7017 Colony Dr		2		3
7013 Colony Dr		1		3
7009 Colony Dr	Commerce Del	1	· · · · · · · · · · · · · · · · · · ·	3
7001 Colony Dr	S Gammon Rd	2	eportment complay from Flavora La La Tara La	3
7012 Tree Ln	S Gammon Rd		apartment complex from Flower Ln to Tree Ln	3
7001 Tree Ln	S Gammon Rd	2		3
202 S Gammon Rd		4	una statute Comment and the first and the first	3
321 Integrity Dr	S Gammon Rd	4	westside Gammon north of Mineral Pt, new construction	3
9332 Harvest Moon Lr		1		4
9331 Vista Meadow D		1		4
9314 Vista Meadow D				4
9330 Vista Meadow D		1	path between 9326 and 9334	4
9408 Harvest Moon Lr	· · · · · · · · · · · · · · · · · · ·	1	· · · · · · · · · · · · · · · · · · ·	4
529 Pine Lawn Pkwy		1		4
521 Pine Lawn Pkwy		1		· 4
413 Pine Lawn Pkwy	Golden Hue Blvd	1		4
409 Pine Lawn Pkwy		1		4
9321 Briar Haven Dr		1		4
9330 Briar Haven Dr		2		4
126 Dine Lewin Dieue		1	park frontage	4
426 Pine Lawn Pkwy				

DISTRICT 9 SAWCUTS - CONTRACT #8369							
	Address	Frontage	# of Sawcuts	Comments	Area (see map)		
420	Briar Haven Dr		1		4		
454	Briar Haven Dr	South Point Rd	2		4		
302	Cross Oak Dr		2	condo frontage north of 9438 Briar Haven on Cross Oak	4		
414	Silicon Prairie Pkwy		1		4		
50	Silicon Prairie Pkwy		· 1	vacant lot between South Point and Cross Oak	4		
319	Yard Dr		>1		4		
301	Yard Dr		1		4		
953	S Pleasant View Rd	S Junction Rd	3	eastside of Junction by pedestrian underpass	4		
29	Watts Rd		11	greenway frontage across from Mobil	4		
230	Watts Rd	S Junction Rd	3	near corner Watts and Junction	4		
	S Junction Rd	· · · · · · · · · · · · · · · · · · ·	1		4		
502	Plaza Dr		2	1 at 512 frontage	4		
201	Highview Dr		11	8205 frontage	4		
202	Highview Dr	Commerce Dr	1	westside Commerce across from 503	4		
02	Highview Dr	Commerce Dr	11	westside Commerce across from 533, at top of ramp	4		
10	Highview Dr	Plaza Dr	1		4		
01	Plaza Dr	Commerce Dr	1	462 Commerce frontage	4		
74	Commerce Dr		2	494 frontage, NW corner Commerce and Watts	4		
37	Commerce Dr		2		4		
30	Commerce Dr	<u> </u>	- 3	Menards frontage	4		
218	Plaza Dr		3	vacant lot frontage by Aidi parking lot up to Watts	4		
202	Highview Dr	Watts Rd	1	SW corner Watts and Commerce	4		
<u>i11</u>	Commerce Dr	Watts Rd	1	SE cormer Watts and Commerce	4		
02	Watts Rd		11	· · · · · · · · · · · · · · · · · · ·	4		
89	Commerce Dr		11	NE corner Watts and Commerce	4		
07	North Brookline Dr	S High Point Rd	10	retirement community frontage and to north	4		
02	Lois Lowry Ln		1		4		
22	Lois Lowry Ln	1	- 3	·····	4		
1	Naylor Cir	Lois Lowry Ln	1		4		
302	Lois Lowry Ln	1 - 1 - 1	2		4		
2	Fleischman Cir	Lois Lowry Ln	1		4		
34	Lois Lowry Ln	<u> </u>	4	park frontage	4		
1	Raskin Cir	Lois Lowry Ln	2		4		
05	Lois Lowry Ln	<u> </u>	11	·····	4		
1	Rylant Cir	Lois Lowry Ln	1		4		
29	Lois Lowry Ln				4		
25 01	Lois Lowry Ln		1		4 4		

#### SECTION E: BIDDERS ACKNOWLEDGEMENT

# ANNUAL HORIZONTAL SAWCUTTING OF CONCRETE SIDEWALK AND INCIDENTAL WORK (DISTRICT 1 & 9)-2019

# CONTRACT NO. 8369

Bidder must state a Unit Price and Total Bid for each item. The Total Bid for each item must be the product of quantity, by Unit Price. The Grand Total must be the sum of the Total Bids for the various items. In case of multiplication errors or addition errors, the Grand Total with corrected multiplication and/or addition shall determine the Grand Total bid for each contract. The Unit Price and Total Bid must be entered numerically in the spaces provided. All words and numbers shall be written in ink.

The undersigned having familiarized himself/herself with the Contract documents, including Advertisement for Bids, Instructions to Bidders, Form of Proposal, City of Madison Standard Specifications for Public Works Construction - 2018 Edition thereto, Form of Agreement, Form of Bond, and Addenda issued and attached to the plans and specifications on file in the office of the City Engineer, hereby proposes to provide and furnish all the labor, materials, tools, and expendable equipment necessary to perform and complete in a workmanlike manner the specified construction on this project for the City of Madison; all in accordance with the plans and specifications as prepared by the City Engineer, including Addenda to the Contract Nos.

through  $\underline{\mathbf{0}}$  issued thereto, at the prices for said work as contained in this proposal. (Electronic bids submittals shall acknowledge addendum under Section E and shall not acknowledge here)

If awarded the Contract, we will initiate action within seven (7) days after notification or in accordance with the date specified in the contract to begin work and will proceed with diligence to bring the project to full completion within the number of work days allowed in the Contract or by the calendar date stated in the Contract.

The undersigned Bidder or Contractor certifies that he/she is not a party to any contract, combination in form of trust or otherwise, or conspiracy in restraint of trade or commerce or any other violation of the anti-trust laws of the State of Wisconsin or of the United States, with respect to this bid or contract or otherwise.

I hereby certify that I have met the Bid Bond Requirements as specified in Section 102.5. (IF BID BOND IS USED, IT SHALL BE SUBMITTED ON THE FORMS PROVIDED BY THE CITY. FAILURE TO DO SO MAY RESULT IN REJECTION OF THE BID).

I hereby certify that all statements herein are made on behalf of <u>madisor Commercial Locidscopes</u> I re (name of corporation, partnership, or person submitting bid) a corporation organized and existing under the laws of the State of <u>priseory</u>.

a partnership consisting of <u>Nett Amble</u>; an individual trading as  $\underline{Presides}$ ; of the City of <u>Medices</u> State of <u>Discours</u>; that I have examined and carefully prepared this Proposal, from the plans and specifications and have checked the same in detail before submitting this Proposal; that I have fully authority to make such statements and submit this Proposal in (its, their) behalf: and that the said statements are true and correct.

davof tehni

SIGNATURE

1.

2.

3.

4

Ŝ.

TITLE, IF ANY

Sworn and subscribed to before me this <u>19</u>

PONI

(Notary Public or other officer authorized to administer oaths) My Commission Expires 4-9-21

Bidders shall not add any conditions or qualifying statements to this Proposal.

E-1

Contract #8369 – Madison Commercial Landscapes Inc.

Section F: Best Value Contracting (BVC)

This section is a required document for the bid to be considered complete. There are two methods for completing the Best Value Contracting (BVC) form. Method one: The form can be filled out online and submitted to this site to be included with your electronic bid. Method two: The form can be downloaded from the site and submitted by hand to the City of Madison.

Method of Submittal for BVC (click in box below to choose) *

I will submit Bid Express fillable online form (BVC).

Best Value Contracting

1. The Contractor shall indicate the non-apprenticeable trades used on this contract. landscaper

2. Madison General Ordinance (M.G.O.), 33.07(7), does provide for some exemptions from the active apprentice requirement. Apprenticeable trades are those trades considered apprenticeable by the State of Wisconsin. Please check applicable box if you are seeking an exemption.

Contractor has a total skilled workforce of four or less individuals in all apprenticeable trades combined.

No available trade training program; The Contractor has been rejected by the only available trade training program, or there is no trade training program within 90 miles.

Contractor is not using an apprentice due to having a journey worker on layoff status, provided the journey worker was employed by the contractor in the past six months.

First time contractor on City of Madison Public Works contract requests a onetime exemption but intends to comply on all future contracts and is taking steps typical of a "good faith" effort.

Contractor has been in business less than one year.

Contractor doesn't have enough journeyman trade workers to qualify for a trade training program in that respective trade.

An exemption is granted in accordance with a time period of a "Documented Depression" as defined by the State of Wisconsin.

3. The Contractor shall indicate on the following section which apprenticeable trades are to be used on this contract. Compliance with active apprenticeship, to the extent required by M.G.O. 33.07(7), shall be satisfied by documentation from an applicable trade training body; an apprenticeship contract with the Wisconsin Department of Workforce Development or a similar agency in another state; or the U.S Department of Labor. This documentation is required prior to the Contractor beginning work on the project site.

The Contractor has reviewed the list and shall not use any apprenticeable trades on this project.

LIST APPRENTICABLE TRADES (check all that apply to your work to be performed on this contract)

BRICKLAYER

CARPENTER

CEMENT MASON / CONCRETE FINISHER

CEMENT MASON (HEAVY HIGHWAY)

CONSTRUCTION CRAFT LABORER

DATA COMMUNICATION INSTALLER

ENVIRONMENTAL SYSTEMS TECHNICIAN / HVAC SERVICE TECH/HVAC INSTALL / SERVICE

GLAZIER

HEAVY EQUIPMENT OPERATOR / OPERATING ENGINEER

INSULATION WORKER (HEAT and FROST)

□ IRON WORKER (ASSEMBLER, METAL BLDGS)

PAINTER and DECORATOR

PLASTERER

PLUMBER

RESIDENTIAL ELECTRICIAN

ROOFER and WATER PROOFER

SHEET METAL WORKER

□ STEAMFITTER

STEAMFITTER (REFRIGERATION)

STEAMFITTER (SERVICE)

TAPER and FINISHER

TELECOMMUNICATIONS (VOICE, DATA and VIDEO) INSTALLER-TECHNICIAN

TILE SETTER

# CONTRACT NO. 8369

# Small Business Enterprise Compliance Report

This information may be submitted electronically through Bid Express or submitted with bid in sealed envelope.

### **Cover Sheet**

Prime Bidder Information

Company:	Madison Commercial Landscapes Inc	
Address:	1871 hwy mm fitchburg	
Telephone Number:	608-835-7700	
Fax Number:	608-835-7987	
Contact Person/Title:	Nate Amble	

Prime Bidder Certification

Name:	Nate Amble	
Title:	president	
Company:	Madison Commercial Landscapes Inc	

I certify that the information contained in this SBE Compliance Report is true and correct to the best of my knowledge and belief.

11

Witness' Signature

Date

2/19/19

Bidder's Signature

C-6

# CONTRACT NO. 8369

# Small Business Enterprise Compliance Report

# Summary Sheet

## SBE Subcontractors Who Are NOT Suppliers

madison commercial landscapes inc saw cutting 100	Name(s) of SBEs Utilized	Type of	Work	% of Total Bid Amount
	madison commercial landscapes			
				9
				9
				9
				9
				9
经济检查的 网络拉拉曼教教会 法法律审判 计计算数 医外周部 化乙基乙酸化乙烯医乙基甲酮基乙烯酮 机合理				
에는 물건을 통해 <mark>있는 것에서 전체 전체에 있는 것, 전체를</mark> 할 것을 수 있는 것을 통해 있는 것 같은 것을 수 있는 것을 수 있는 것 같은 것 것 같은 것을 하는 것을 하는 것이다. 것은 것 같은 것				1 I I I I I I I I I I I I I I I I I I I

# Subtotal SBE who are NOT suppliers:

#### SBE Subcontractors Who Are Suppliers

	Nar	ne(s	s) ol	SB	Es	Util	ize	đ									T	ype	<b>e</b> 0	ŕ٧	loi	k				ар 197 197				f To \mo	tal unt
																				1 A.											%
															1																%
																				dir Al	24 										. %
-																		•													%
																															%
																		-													%
	Sul	otot	al C	ont	rac	tor	s vi	ho	ı ar	e s	sur	ppl	ier	5.				9	6 X	0.(	5 =				%	(di:	sco	unt	ed	to 61	<b>)%</b> )

Total Percentage of SBE Utilization: 100

C-7

# ANNUAL HORIZONTAL SAWCUTTING OF CONCRETE SIDEWALK AND INCIDENTAL CONCRETE WORK (DISTRICT 1 & 9) - 2019

CONTRACT NO. 8369 DATE: 2/21/19

			Commercial capes Inc.
Item	Quantity	Price	Extension
Section B: Proposal Page 10911.0 - MOBILIZATION - EACH	10.00	\$1.00	\$10.00
30506.0 - RESET BRICK PAVERS - SIDEWALK REPLACEMENT			,
PROGRAM - S.F.	20.00	\$0.01	\$0.20
30601.0 - HORIZONTAL SAWCUT CONCRETE SIDEWALKS,			
DRIVEWAYS, TRAFFIC ISLANDS & STEPS - INCH-FEET	8800.00	\$12.50	\$110,000.00
3 Items	Totals		\$110,010.20

Bond # 64513390

#### SECTION G: BID BOND

KNOW ALL MEN BY THESE PRESENT, THAT Principal and Surety, as identified below, are held and firmly bound unto the City of Madison, (hereinafter referred to as the "Obligee"), in the sum of five per cent (5%) of the amount of the total bid or bids of the Principal herein accepted by the Obligee, for the payment of which the Principal and the Surety bind themselves, their heirs, executors, administrators, successors and assigns, jointly and severally, firmly by these presents.

The conditions of this obligation are such that, whereas the Principal has submitted, to the City of Madison a certain bid, including the related alternate, and substitute bids attached hereto and hereby made a part hereof, to enter into a contract in writing for the construction of:

### ANNUAL HORIZONTAL SAWCUTTING OF CONCRETE SIDEWALK AND INCIDENTAL WORK (DISTRICT 1 & 9) - 2019 CONTRACT NO. 8369

1. If said bid is rejected by the Obligee, then this obligation shall be void.

2

Dev 01/20040.8260 Scene dee

If said bid is accepted by the Obligee and the Principal shall execute and deliver a contract in the form specified by the Obligee (properly completed in accordance with said bid) and shall furnish a bond for his/her faithful performance of said contract, and for the payment of all persons performing labor or furnishing materials in connection therewith, and shall in all other respects perform the agreement created by the acceptance of said bid, then this obligation shall be void.

If said bid is accepted by the Obligee and the Principal shall fail to execute and deliver the contract and the performance and payment bond noted in 2. above executed by this Surety, or other Surety approved by the City of Madison, all within the time specified or any extension thereof, the Principal and Surety agree jointly and severally to forfeit to the Obligee as liquidated damages the sum mentioned above, it being understood that the liability of the Surety for any and all claims hereunder shall in no event exceed the sum of this obligation as stated, and it is further understood that the Principal and Surety reserve the right to recover from the Obligee that portion of the forfeited sum which exceed the actual liquidated damages incurred by the Obligee.

The Surety, for value received, hereby stipulates and agrees that the obligations of said Surety and its bond shall be in no way impaired or affected by an extension of the time within which the Obligee may accept such bid, and said Surety does hereby waive notice of any such extension.

G-1

IN WITNESS WHEREOF, the Principal and the Surety have hereunto set their hands and seals, and such of them as are corporations have caused their corporate seals to be hereto affixed and these presents to be signed by their proper officers, on the day and year set forth below.

eal	PRINCIPAL	
	Madison Commercial Landscapes Inc.	
	Name of Principal	
	- March	∂/20// g
	B Z	Date
	Nake Drabbe 1	2 A CONTRACTOR OF CONTRACTOR O
	Name and Title	
el 🕴	SURETY	
	Western Surety Company	
	Name of Surety	

February 21, 2019

Date

Patricia K Wianecki, Attorney-in-fact

ahucia Klusianic

Name and Title

This certifies that I have been duly licensed as an agent for the above company in Wisconsin under National Provider No. 65/852 for the year 32/9, and appointed as attorney in fact with authority to execute this bid bond and the payment and performance bond referred to above, which power of attorney has not been revoked.

1	Fehru	arne	n .	010				G	reen	e-Ni	esen	Inst	rance	e Aa	enev	. Inc					ß	CORPO SEA		A
-	Date	<u></u>					1	· · · · · · · · · · · · · · · · · · ·			ture										-8	CD 2	MAJE	E
												Tas di		24 - 12 24 646 A							ų,	oe A 入		7
				dina. Tava					siuu Iress		rsity	<u>, 19</u>	Ċ.	Containté	ili. Kiisutti		- marcuis		2002.2	 in di ka		ч <u>т</u>	<b>W</b>	
								MUR	11 <b>4</b> 25															

608-831-3168

Telephone Number

Niddleton, WI 53562 City, State and Zip Code

NOTE TO SURETY & PRINCIPAL

Rev: 01/25/2012-35:60 Specs date

The bid submitted which this bond guarantees shall be rejected if the following instrument is not attached to this bond.

Power of Attorney showing that the agent of Surety is currently authorized to execute bonds on behalf of the Surety, and in the amounts referenced above.

G-2

# Western Surety Company

#### POWER OF ATTORNEY - CERTIFIED COPY

6451 3390 Bond No.

Know All Men By These Presents, that WESTERN SURETY COMPANY, a corporation duly organized and existing under the laws of the State of South Dakota, and having its principal office in Sioux Falls, South Dakota (the "Company"), does by these presents make, Patricia K Wianeck: constitute and appoint

its true and lawful attorney(s)-in-fact, with full power and authority hereby conferred, to execute, acknowledge and deliver for and on its behalf as Surety, bonds for:

Principal Madison Commercial Landscapes Inc.

# Obligee: City of Madison

Amount: \$1,000,000.00

and to bind the Company thereby as fully and to the same extent as if such bonds were signed by the Vice President, sealed with the corporate seal of the Company and duly attested by its Secretary, hereby ratifying and confirming all that the said attorney(s)-in-fact may do within the above stated limitations. Said appointment is made under and by authority of the following bylaw of Western Surety Company which remains in full force and effect.

"Section 7. All bonds, policies, undertakings, Powers of Attorney or other obligations of the corporation shall be executed in the corporate name of the Company by the President, Secretary, any Assistant Secretary, Treasurer, or any Vice President or by such other officers as the Board of Directors may authorize. The President, any Vice President, Secretary, any Assistant Secretary, or the Treasurer may appoint Attorneys in Fact or agents who shall have authority to issue bonds, policies, or undertakings in the name of the Company. The corporate seal is not necessary for the validity of any bonds, policies, undertakings, Powers of Attorney or other obligations of the corporation. The signature of any such officer and the corporate seal may be printed by facsimile."

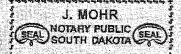
If Bond No. 64513390 Mav ____ is not issued on or before midnight of authority conferred in this Power of Attorney shall expire and terminate.

hereaf, Western Surety Company has caused these presents to be signed by its Vice President, Paul T. Bruflat, and its ed this _ day of February



SURET COMPANY ruflat, Vice President

____, in the year _________, before me, a notary public, personally appeared On this lat day of February Paul T. Bruflat, who being to me duly sworn, acknowledged that he signed the above Power of Attorney as the aforesaid officer of WESTERN SURETY COMPANY and acknowledged said instrument to be the voluntary act and deed of said corporation.



2019.

Public - South Dakota

day of

My Commission Expires June 2021 I the undersigned officer of Western Surety Company, a stock corporation of the State of South Dakota, do hereby certify that the attached Power of Attorney is in full force and effect and is irrevocable, and furthermore, that Section 7 of the bylaws of the Company as set forth in the Power of Attorney is now in force.

In testimony whereof, I have hereonto set my hand and seal of Western Surety Company this

SURE LY COMPANY Paul T. Kruflat, Vice President

To validate bond authenticity, go to www.cnasurety.com > Owner/Obligee Services > Validate Bond Coverage.

Form F5306-10-2017

February

### SECTION H: AGREEMENT

THIS AGREEMENT made this 20 day of <u>Murch</u> in the year Two Thousand and Nineteen between <u>MADISON COMMERCIAL LANDSCAPES INC.</u> hereinafter called the Contractor, and the City of Madison, Wisconsin, hereinafter called the City.

WHEREAS, the Common Council of the said City of Madison under the provisions of a resolution adopted **MARCH 19, 2019**, and by virtue of authority vested in the said Council, has awarded to the Contractor the work of performing certain construction.

NOW, THEREFORE, the Contractor and the City, for the consideration hereinafter named, agree as follows:

**Scope of Work.** The Contractor shall, perform the construction, execution and completion of the following listed complete work or improvement in full compliance with the Plans, Specifications, Standard Specifications, Supplemental Specifications, Special Provisions and contract; perform all items of work covered or stipulated in the proposal; perform all altered or extra work; and shall furnish, unless otherwise provided in the contract, all materials, implements, machinery, equipment, tools, supplies, transportation, and labor necessary to the prosecution and completion of the work or improvements:

# ANNUAL HORIZONTAL SAWCUTTING OF CONCRETE SIDEWALK AND INCIDENTAL WORK (DISTRICT 1 & 9) - 2019 CONTRACT NO. 8369

2. Completion Date/Contract Time. Construction work must begin within seven (7) calendar days after the date appearing on mailed written notice to do so shall have been sent to the Contractor and shall be carried on at a rate so as to secure full completion <u>SEE SPECIAL PROVISIONS</u>, the rate of progress and the time of completion being essential conditions of this Agreement.

 Contract Price. The City shall pay to the Contractor at the times, in the manner and on the conditions set forth in said specifications, the sum of <u>ONE HUNDRED TEN THOUSAND TEN</u> <u>AND 20/100</u> (\$110,010.20) Dollars being the amount bid by such Contractor and which was awarded to him/her as provided by law.

Affirmative Action. In the performance of the services under this Agreement the Contractor agrees not to discriminate against any employee or applicant because of race, religion, marital status, age, color, sex, disability, national origin or ancestry, income level or source of income, arrest record or conviction record, less than honorable discharge, physical appearance, sexual orientation, gender identity, political beliefs, or student status. The Contractor further agrees not to discriminate against any subcontractor or person who offers to subcontract on this contract because of race, religion, color, age, disability, sex, sexual orientation, gender identity or national origin.

The Contractor agrees that within thirty (30) days after the effective date of this agreement, the Contractor will provide to the City Affirmative Action Division certain workforce utilization statistics, using a form to be furnished by the City.

If the contract is still in effect, or if the City enters into a new agreement with the Contractor, within one year after the date on which the form was required to be provided, the Contractor will provide updated workforce information using a second form, also to be furnished by the City. The second form will be submitted to the City Affirmative Action Division no later than one year after the date on which the first form was required to be provided.

The Contractor further agrees that, for at least twelve (12) months after the effective date of this contract, it will notify the City Affirmative Action Division of each of its job openings at facilities in Dane County for which applicants not already employees of the Contractor are to be considered.

1.

4.

The notice will include a job description, classification, qualifications and application procedures and deadlines. The Contractor agrees to interview and consider candidates referred by the Affirmative Action Division if the candidate meets the minimum qualification standards established by the Contractor, and if the referral is timely. A referral is timely if it is received by the Contractor on or before the date started in the notice.

#### Articles of Agreement Article I

The Contractor shall take affirmative action in accordance with the provisions of this contract to insure that applicants are employed, and that employees are treated during employment without regard to race, religion, color, age, marital status, disability, sex, sexual orientation, gender identity or national original and that the employer shall provide harassment free work environment for the realization of the potential of each employee. Such action shall include, but not be limited to, the following: employment, upgrading, demotion or transfer, recruitment or recruitment advertising, layoff or termination, rates of pay or other forms of compensation and selection for training including apprenticeship insofar as it is within the control of the Contractor. The Contractor agrees to post in conspicuous places available to employees and applicants notices to be provided by the City setting out the provisions of the nondiscrimination clauses in this contract.

#### Article II

The Contractor shall in all solicitations or advertisements for employees placed by or on behalf of the Contractors state that all qualified or qualifiable applicants will be employed without regard to race, religion, color, age, marital status, disability, sex, sexual orientation, gender identity or national origin.

#### Article III

The Contractor shall send to each labor union or representative of workers with which it has a collective bargaining agreement or other contract or understanding a notice to be provided by the City advising the labor union or worker's representative of the Contractor's equal employment opportunity and affirmative action commitments. Such notices shall be posted in conspicuous places available to employees and applicants for employment.

#### Article V

The Contractor agrees that it will comply with all provisions of the Affirmative Action Ordinance of the City of Madison, including the contract compliance requirements. The Contractor agrees to submit the model affirmative action plan for public works contractors in a form approved by the Affirmative Action Division Manager.

#### Article VI

The Contractor will maintain records as required by Section 39.02(9)(f) of the Madison General Ordinances and will provide the City Affirmative Action Division with access to such records and to persons who have relevant and necessary information, as provided in Section 39.02(9)(f). The City agrees to keep all such records confidential, except to the extent that public inspection is required by law.

#### Article VII

In the event of the Contractor's or subcontractor's failure to comply with the Equal Employment Opportunity and Affirmative Action Provisions of this contract or Section 39.03 and 39.02 of the Madison General Ordinances, it is agreed that the City at its option may do any or all of the following:

- 1. Cancel, terminate or suspend this Contract in whole or in part.
- 2. Declare the Contractor ineligible for further City contracts until the Affirmative Action requirements are met.
- 3. Recover on behalf of the City from the prime Contractor 0.5 percent of the contract award price for each week that such party fails or refuses to comply, in the nature of liquidated damages, but not to exceed a total of five percent (5%) of the contract price, or ten thousand dollars (\$10,000), whichever is less. Under public works contracts, if a subcontractor is in noncompliance, the City may recover liquidated damages from the prime Contractor in the manner described above. The preceding sentence shall not be construed to prohibit a prime Contractor from recovering the amount of such damage from the non-complying subcontractor.

#### Article VIII

The Contractor shall include the above provisions of this contract in every subcontract so that such provisions will be binding upon each subcontractor. The Contractor shall take such action with respect to any subcontractor as necessary to enforce such provisions, including sanctions provided for noncompliance.

#### Article IX

The Contractor shall allow the maximum feasible opportunity to small business enterprises to compete for any subcontracts entered into pursuant to this contract. (In federally funded contracts the terms "DBE, MBE and WBE" shall be substituted for the term "small business" in this Article.)

5. Substance Abuse Prevention Program Required. Prior to commencing work on the Contract, the Contractor, and any Subcontractor, shall have in place a written program for the prevention of substance abuse among its employees as required under Wis. Stat. Sec. 103.503.

#### 6. **Contractor Hiring Practices.**

#### Ban the Box - Arrest and Criminal Background Checks. (Sec. 39.08, MGO)

This provision applies to all prime contractors on contracts entered into on or after January 1, 2016, and all subcontractors who are required to meet prequalification requirements under MGO 33.07(7)(I), MGO as of the first time they seek or renew pre-qualification status on or after January 1, 2016. The City will monitor compliance of subcontractors through the pre-qualification process.

a. **Definitions.** For purposes of this section, "Arrest and Conviction Record" includes, but is not limited to, information indicating that a person has been questioned, apprehended, taken into custody or detention, held for investigation, arrested, charged with, indicted or tried for any felony, misdemeanor or other offense pursuant to any law enforcement or military authority.

"Conviction record" includes, but is not limited to, information indicating that a person has been convicted of a felony, misdemeanor or other offense, placed on probation, fined, imprisoned or paroled pursuant to any law enforcement or military authority.

"Background Check" means the process of checking an applicant's arrest and conviction record, through any means.

**b. Requirements.** For the duration of this Contract, the Contractor shall:

- Remove from all job application forms any questions, check boxes, or other inquiries regarding an applicant's arrest and conviction record, as defined herein.
- 2. Refrain from asking an applicant in any manner about their arrest or conviction record until after conditional offer of employment is made to the applicant in question.
- 3. Refrain from conducting a formal or informal background check or making any other inquiry using any privately or publicly available means of obtaining the arrest or conviction record of an applicant until after a conditional offer of employment is made to the applicant in question.
- 4. Make information about this ordinance available to applicants and existing employees, and post notices in prominent locations at the workplace with information about the ordinance and complaint procedure using language provided by the City.
- 5. Comply with all other provisions of Sec. 39.08, MGO.
- c. **Exemptions:** This section shall not apply when:

1.

1.

- Hiring for a position where certain convictions or violations are a bar to employment in that position under applicable law, or
- 2. Hiring a position for which information about criminal or arrest record, or a background check is required by law to be performed at a time or in a manner that would otherwise be prohibited by this ordinance, including a licensed trade or profession where the licensing authority explicitly authorizes or requires the inquiry in question.

To be exempt, Contractor has the burden of demonstrating that there is an applicable law or regulation that requires the hiring practice in question, if so, the contractor is exempt from all of the requirements of this ordinance for the position(s) in question.

# ANNUAL HORIZONTAL SAWCUTTING OF CONCRETE SIDEWALK AND INCIDENTAL WORK (DISTRICT 1 & 9) - 2019 CONTRACT NO. 8369

IN WITNESS WHEREOF, the Contractor has hereunto set his/her hand and seal and the City has caused this contract to be sealed with its corporate seal and to be executed by its Mayor and City Clerk on the dates written below.

MADISON COMMERCIAL LANDSCAPES INC.

Countersigned.

Witness A

9		Company Name	5
Witness	<u>3-12-19</u> Date	President	3-12-19 Date
Witness	<u>3-12-19</u> Date	Secretary Treasurey	- 3-12-19 Date
CITY OF MADISON, WISCONSIN			
Provisions have been made to pa that will accrue under this contract.	y the liability	Approved as to form:	
Culilide	4-1-19	MAP. M	7
Finance Director	Date	City Attorney	Date
du Cim	4.7.19	Par A.	4.2.19
Witness	Date	Mayor	Date
Junh &A-	3-26-19	Elli roc	3.26.19
Witness /	Date	City Clerk	Date

## SECTION I: PAYMENT AND PERFORMANCE BOND

KNOW ALL MEN BY THESE PRESENTS, that we MADISON COMMERCIAL LANDSCAPES INC. as principal, and Western Surety Company of Chicago, IL as surety, are held and firmly bound unto the City of Madison, Wisconsin, in the sum of <u>ONE HUNDRED TEN THOUSAND TEN AND 20/100</u> (\$110,010.20) Dollars, lawful money of the United States, for the payment of which sum to the City of Madison, we hereby bind ourselves and our respective executors and administrators firmly by these presents.

The condition of this Bond is such that if the above bounden shall on his/her part fully and faithfully perform all of the terms of the Contract entered into between hlm/herself and the City of Madison for the construction of:

# ANNUAL HORIZONTAL SAWCUTTING OF CONCRETE SIDEWALK AND INCIDENTAL WORK (DISTRICT 1 & 9) - 2019 CONTRACT NO. 8369

in Madison, Wisconsin, and shall pay all claims for labor performed and material furnished in the prosecution of said work, and save the City harmless from all claims for damages because of negligence in the prosecution of said work, and shall save harmless the said City from all claims for compensation (under Chapter 102, Wisconsin Statutes) of employees and employees of subcontractor, then this Bond is to be vold, otherwise of full force, virtue and effect.

Signed and sealed thisda	tay of	March, 2019	
Countersigned:	· .	MADISON COMMERCIAL LANDSCAPES	INC.
AQ	_	Company Name (Principal)	s
Witness		President	Seal
Secretary			CORPORATE
Approved as to form:		Western Surety Company	SEAL
$\Lambda \cdot \Lambda $		Surety	Seal CONTRACTOR
City Attorney	-	By PATRICIA K WIANECKI Yatuc Attorney-in-Fact	<u>la K</u> Dianechi
This certifies that I have been duly licensed as National Producer Number $6512852$ f	an a for th	gent for the above company in Wisconsin e year <u>2019</u> , and appointed as attorney-i	under n-fact
with authority to execute this payment and perforrevoked.			

Jarch 20, 2019

Ticia K Wianechi

Agent Signature

, a e ./c

# Western Surety Company

#### POWER OF ATTORNEY - CERTIFIED COPY

Bond No. 64553476

its true and lawful attorney(s)-in-fact, with full power and authority hereby conferred, to execute, acknowledge and deliver for and on its behalf as Surety, bonds for:

Principal: Madison Commercial Landscapes Inc. Obligee: City of Madison


Amount: \$1,000,000.00

and to bind the Company thereby as fully and to the same extent as if such bonds were signed by the Vice President, sealed with the corporate seal of the Company and duly attested by its Secretary, hereby ratifying and confirming all that the said attorney(s)-in-fact may do within the above stated limitations. Said appointment is made under and by authority of the following bylaw of Western Surety Company which remains in full force and effect.

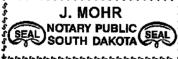
"Section 7. All bonds, policies, undertakings, Powers of Attorney or other obligations of the corporation shall be executed in the corporate name of the Company by the President, Secretary, any Assistant Secretary, Treasurer, or any Vice President or by such other officers as the Board of Directors may authorize. The President, any Vice President, Secretary, any Assistant Secretary, or the Treasurer may appoint Attorneys in Fact or agents who shall have authority to issue bonds, policies, or undertakings in the name of the Company. The corporate seal is not necessary for the validity of any bonds, policies, undertakings, Powers of Attorney or other obligations of the corporation. The signature of any such officer and the corporate seal may be printed by facsimile."

If Bond No. <u>64553476</u> is not issued on or before midnight of <u>November 29, 2019</u>, all authority conferred in this Power of Attorney shall expire and terminate.

In Tipes Whereaf Western Surety Company has caused these presents to be signed by its Vice President, Paul T. Bruflat, and its corporate sear to be attack this <u>20th</u> day of <u>March</u>, <u>2019</u>.



On this <u>20th</u> day of <u>March</u>, in the year <u>2019</u>, before me, a notary public, personally appeared Paul T. Bruflat, who being to me duly sworn, acknowledged that he signed the above Power of Attorney as the aforesaid officer of WESTERN SURETY COMPANY and acknowledged said instrument to be the voluntary act and deed of said corporation.



arv Public - South Dakota

I the undersigned officer of Western Surety Company, a stock corporation of the State of South Dakota, do hereby certify that the attached Power of Attorney is in full force and effect and is irrevocable, and furthermore, that Section 7 of the bylaws of the Company as set forth in the Power of Attorney is now in force.

In testimony whereof, I have hereunto set my hand and seal of Western Sure	ty Company this	20th	day of
March, <u>2019</u> W	ESTERN	SURETY	COMPANY

Tal. Bufft Paul T. Bruflat, Vice President

To validate bond authenticity, go to <u>www.cnasurety.com</u> > Owner/Obligee Services > Validate Bond Coverage.